WILDLIFE RESPONSE PLAN FOR OIL SPILLS IN CALIFORNIA



June 2011

WILDLIFE RESPONSE PLAN FOR CALIFORNIA List of Acronymsvi **TABLE OF CONTENTS** 3.4.1 Migratory Bird Treaty Act 10 4. WILDLIFE BRANCH ORGANIZATION......14

4.5 Interaction With Other ICS Sections	30
4.6 Wildlife Branch Director (WBD) Duties	30
5. Office of Spill Prevention and Response (OSPR)	32
5.1 Office of Spill Prevention and Response (OSPR)	32
5.2 Oiled Wildlife Care Network (OWCN)	34
5.3. Volunteers	37
5.4 Wildlife Experts/Contractors	37
5.5 Potential Responsible Party	37
5.6 Personnel Safety	38
5.7 Interaction with Local Agencies	38
6. PREVENTING AND REDUCING IMPACTS TO WILDLIFE AND OTHER RESOURCES	40
6.1 Considerations for Implementing Response Countermeasures	40
6.2 Reducing Disturbance-Related Impacts to Wildlife	41
6.3 Wildlife Hazing	42
6.4 Pre-emptive Capture of Wildlife	43
6.5 Wildlife Capture Guidelines	43
7. ACTIVATION OF OSPR WILDLIFE OPERATIONS	44
7.1 Activation of OSPR Wildlife Operations Resources	44
7.2 Activation of OWCN Wildlife Branch Operations Resources	44
7.3 Criteria for Activating Wildlife Branch Operations	45
7.3.1 OWCN Notification	45
7.3.2 OWCN Activation	46
7.4 Criteria for Deactivating/Demobilizing Wildlife Branch Operations	47

FIGURES AND TABLES

Figure 1	Wildlife Branch Position in the Unified Command/ICS Organization	. 5
Figure 2	Wildlife Branch Organization	15
Figure 3	Map of Oiled Wildlife Care Network Facilities	35
Table 1	Wildlife Operations Resource Table - Recommended Tiered Level Response of Personnel	32
Table 2	Participating Centers of the Oiled Wildlife Care Network	33

WILDLIFE RESPONSE PLAN APPENDICES

APPENDIX I: RESOURCES

a. Key Phone Numbers51
b. List of Internal OSPR Resources51
c. List of Internet Resources51
d. List of Threatened and Endangered Coastal Species (animals only) 52

APPENDIX II: SPECIAL PROTOCOLS & PLANS

a. Guidelines for Spill Response Involving Snowy Plovers	. 55
b. Guidelines for Spill Response involving Least Terns	. 59
c. Guidelines for Spill Response Involving Clapper Rails	. 62
d. Protocol for Wildlife Response at the Farallon Islands NWR	. 65
e. Biosecurity Requirements for the Channel Islands National Park	. 69
f. Sea Otter Oil Spill Contingency Plan	. 73
g. Wildlife-Specific Safety Plan	. 76

APPENDIX III: FORMS

a. Beach Search Effort Log	84
b. Wildlife Recovery and Transportation Daily Report Form	89
c. Shoreline Wildlife Reconnaissance Survey Form	91
d. Wildlife Care and Processing Daily Report Form	92
e. Processing Unit Forms	94
f. Volunteer Forms	107

Acronyms Used in the Oiled Wildlife Response Plan

ACP	Area Contingency Plan
ART	Applied Response Technology
ATV	All Terrain Vehicle
BLM	Bureau of Land Management
CalEMA	California Emergency Management Agency
CWHR	California Wildlife Habitat Relationship System
DFG	Department of Fish and Game
DPR	Department of Parks and Recreation
DWR	Department of Water Resources
EPA	U. S. Environmental Protection Agency
ESI	Environmental Sensitivity Index
FESA	Federal Endangered Species Act
FOSC	Federal On-Scene Coordinator
GIS	Geographic Information System
GPS	Global Positioning System
IAP	Incident Action Plan
ICS	Incident Command System
ISB	In-situ Burning
MMSN	Marine Mammal Stranding Network
NMFS	National Marine Fisheries Service
NOAA	National Oceanic and Atmospheric Administration
NOS	National Ocean Service
NPS	National Park Service
OPA-90	Oil Pollution Act of 1990
OSPR	Office of Spill Prevention and Response
OSPRA	Lempert-Keene-Seastrand Oil Spill Prevention and
	Response Act
OWCN	Oiled Wildlife Care Network
PIO	Public Information Officer
RCP	Regional Contingency Plan
RP	Responsible Party
SCAT	Shoreline Cleanup Assessment Team
SSO	Site Safety Officer
SLC	State Lands Commission
SOSC	State On-scene Coordinator
SWRCB	California State Water Resources Control Board
UC	Unified Command
USCG	U. S. Coast Guard
USFWS	U. S. Fish and Wildlife Service
WBD	Wildlife Branch Director

WILDLIFE RESPONSE PLAN FOR CALIFORNIA

1. PREFACE

Wildlife are put at risk or injured when oil is spilled into the marine or terrestrial environment. Both Federal and State statutes mandate protection, rescue, and rehabilitation of oiled wildlife.

In response to the Federal Oil Pollution Act of 1990 (OPA 90), the National Oil and Hazardous Substances Pollution Contingency Plan ("National Contingency Plan" or NCP) update of 1994 stipulates that Area Contingency Plans (ACPs) contain a Fish and Wildlife and Sensitive Environments Plan "in order to provide for coordinated, immediate and effective protection, rescue, and rehabilitation of, and minimization of risk of injury to, fish and wildlife resources and habitat."

Similarly, the State of California's Lempert-Keene-Seastrand Oil Spill Prevention and Response Act (OSPRA) requires:

- Development of contingency plans for the protection of fish and wildlife;
- Establishment and funding of a network of rescue and rehabilitation facilities for seabirds, sea otters, and other marine wildlife;
- Assessment of injuries to natural resources from a spill; and
- Development of restoration plans to compensate for adversely affected wildlife resources and habitats.

To address these statutory mandates, this Wildlife Response Plan for Oil Spills in California (Plan) has been developed by a group of Federal and State agencies and other interested parties. The Plan is a joint document of the U.S. Coast Guard (USCG) and the California Department of Fish and Game, Office of Spill Prevention and Response (OSPR), and is part of the Regional Contingency Plan (RCP) for Federal Region IX (California, Nevada, and Arizona), although it is also designed to function as a stand-alone document.

The Wildlife Branch is in the Operations Section of the Incident Command System (ICS) for oil spill response. The Plan details the Wildlife Branch's purposes, goals, objectives, responsibilities, and structure. The Wildlife Branch structure required in California and detailed in this plan is expanded beyond that described in the National Contingency Plan (and USCG Incident Management Handbook) at the Group level. As is always true, the structure may be expanded or contracted to fit the need, but the mission remains unchanged.

In California, the principal objectives of Wildlife Operations during a spill response are to:

- Provide best achievable protection to wildlife and habitats from contamination;
- Minimize injuries to wildlife and habitats from the contamination;
- Minimize injuries to wildlife from the cleanup;
- Provide best achievable care for injured wildlife;
- Document adverse effects that result from the spill and cleanup; and
- Prevent injuries to responders and the public.

While the Plan has been designed principally to cover oil spills in marine waters as required by Federal and State law, it is applicable to inland oil and non-oil spills as well. The organizational structure, roles, and responsibilities remain the same, although some functions may be altered, as appropriate, and binding Federal and State law governing the activation and mandate of wildlife response elements may differ.

1.1. History and Future Updates to the Wildlife Response Plan

The Plan was first drafted and adopted in 1999 as the statewide plan for wildlife response (prior to this, each ACP had its own similar wildlife response element). In a 2005 revision, the Plan was modified and expanded to ensure that the statutory requirements of best achievable treatment, protection, and restoration of wildlife are met. This 2011 revision clarifies the organizational structure, and modifies and details the required duties of the different positions within the Wildlife Branch. Additionally, this version was condensed and most of the appendices that were in the 2005 version have been removed and placed in what is now the OSPR Wildlife Operations Handbook (an internal agency resource).

The Plan was developed jointly by a working group of government agencies and interested parties. The Working Group included personnel from: OSPR, USCG, U.S. Fish and Wildlife Service (USFWS), National Oceanic and Atmospheric Administration (NOAA), California Department of Parks and Recreation (DPR), National Park Service (NPS), the California Coastal Commission, the UC Davis Wildlife Health Center, and industry. The Plan has been developed to meet the National Contingency Plan's Fish and Wildlife and Sensitive Environments Plan requirements set forth in 40 CFR Part 300, Sections 300.210(c)(4), and to be used throughout California (the only coastal portion of Federal Region IX).

This plan will be updated and/or revised if policy changes occur or if new protocols are developed. In addition, lessons learned from spills will be taken into account. This document should be considered a "living document" that is updated periodically. At a minimum, the Plan will be thoroughly reviewed approximately every three years to assess the need for revision, and should be reviewed any time that the Region IX RCP is updated.

2. INTRODUCTION

When oil spills occur in California, the ICS is used as the organizational structure to coordinate response actions. The actual response organization grows to fit the level of response necessary for a specific incident. For that reason, when a specific ICS position is discussed in the Plan, readers should realize positions and duties may not be needed or may be combined. Readers new to the ICS should keep in mind that various people may fill any given ICS position, and normal day-to-day job titles do not relate to ICS position titles. If a suggested ICS position is not filled, the responsibility for the unfilled position's duties falls to the next higher ICS position. Those tasks still get done unless they don't apply to the particular response.

The ICS organizational structure in an oil spill response typically includes the Unified Command (UC) and the Operations, Planning, Logistics and Finance Sections. In California, response actions concerning the protection, identification, rescue, processing and rehabilitation of oiled or wildlife at risk are performed by the Wildlife Branch (sometimes referred to as Wildlife Operations), a branch in the Operations Section within the ICS (Figure 1). This Plan describes the responsibilities and capabilities of the Wildlife Branch within an ICS (under the UC) during an oil spill. The Plan describes procedures to be used, along with personnel and equipment needed, to meet wildlife protection responsibilities of Federal and State governments during a spill.

Primary responsibility for oiled wildlife protection, rescue, and rehabilitation will most likely be handled by OSPR because it has legal mandates as the lead state trustee agency for fish, wildlife and their habitats (Fish and Game Code Sections 1802 and 711.7) as well as specialized expertise with California's wildlife. Also, under OSPRA, OSPR has the mandate and the capacity to mobilize its wildlife response resources immediately, if necessary, to provide the best achievable protection for the state's wildlife in the event of a marine oil spill, in accordance with the State Contingency Plan and the ACP (Government Code §§ 8574.7, 8670.3(c) (1), 8670.5, and 8670.7(b)). Barring any unusual circumstances, an OSPR employee usually assumes the role of Wildlife Branch Director (WBD). Therefore, when a spill has occurred, it is imperative to notify OSPR in a timely manner, because the best time to prevent or minimize adverse effects upon wildlife is during the earliest stages of the spill response.

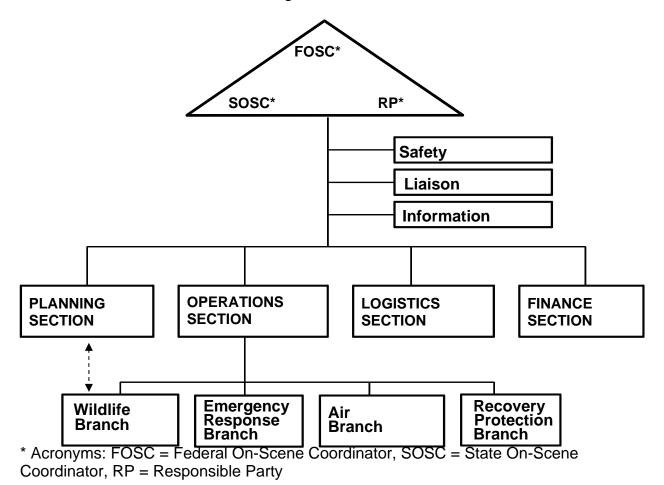
Although the Wildlife Branch is integrated into the ICS, it is self-directed in many ways and largely self-contained with regard to wildlife response resources (both staff and equipment). The Wildlife Branch gathers much of its own spill information through wildlife reconnaissance, staffs its own Branch with pre-trained experts (e.g., biologists, veterinarians, rehabilitation staff, processing staff, capture experts, volunteers), and typically prepares its own sections of the Incident Action Plan for the Planning Section.

Although the Wildlife Branch is self-directed and self-contained in many ways, coordination between the Wildlife Branch and other Sections within the ICS is critical. The Wildlife Branch provides the Planning Section and Situation Unit with potential and known wildlife concerns, wildlife reconnaissance data, and wildlife recovery locations.

The Planning and Operations Sections use this information to aid in strategic assessment and for planning response strategies. The Planning Section should use this information to evaluate different response countermeasures and strategies (including "no action") in order to reduce or prevent adverse effects to wildlife and wildlife habitat from response actions.

Through the Situation and Environmental Units in the Planning Section, the WBD also must provide the UC with updated wildlife statistics during the response. This information is also frequently relayed to the Joint Information Center (JIC) to be used in press releases. The WBD needs information from the other Sections as well. For example, the Resources at Risk Specialist in Planning (Environmental Unit) can provide information about sensitive species and habitats, maps of sensitive areas, and sensitive cultural resource location information for use when planning Wildlife Branch operations.

Figure 1. Wildlife Branch position in the UC/ICS Organization. Typically the UC is comprised of a representative from the federal government (USCG or USEPA), state government (OSPR) and the responsible party (RP). Local governments may also be represented in the UC. The Wildlife Branch interacts closely with the Environmental and Situation Units within the Planning Section.



3. STATUTORY BASIS FOR WILDLIFE BRANCH OPERATIONS

3.1 Federal and State Law Mandates

The Federal Oil Pollution Act of 1990 (OPA-90) requires that a Fish and Wildlife and Sensitive Environment Plan be developed for the National Contingency Plan, in consultation with the USFWS, NOAA, and other interested parties, including state fish and wildlife agencies (33 U.S.C. § 1321(d)(2)(M)). The NCP (the National Oil and Hazardous Substances Pollution Contingency Plan, updated in 1994), calls for Fish and Wildlife and Sensitive Environments Plans to be included in ACPs "in order to provide for coordinated, immediate and effective protection, rescue, rehabilitation of, and minimization of risk of injury to fish and wildlife resources and habitat." In 40 CFR Part 300, Section 300.210(c)(4), the requirements for this plan are set forth as an annex to Regional or Area Contingency Plans. The Plan has been written in conjunction with other sections of the RCP to address these Federal requirements.

In most respects, the fish and wildlife provisions of California's OSPRA (Government Code §§ 8574.7, 8670.37.5) parallel the OPA-90 provisions for fish and wildlife protection during spill responses. Under OSPRA, OSPR's Administrator has several duties regarding living natural resources. The OSPR Administrator must:

- Develop contingency plans for the protection of fish and wildlife;
- Assess injuries to natural resources;
- Establish rescue and rehabilitation stations for oiled seabirds, sea otters, and other marine mammals; and
- Require restoration plans for wildlife resources including habitat following spills.

The OSPRA and subsequent legislation provides for the establishment and funding of the Oiled Wildlife Care Network (OWCN; Government Code § 8670.37.5) as an essential component of California's wildlife response capability. Facilities within the OWCN "shall be established and maintained in a state of preparedness to provide the best achievable treatment for marine mammals and birds affected by an oil spill in marine waters." Both the recovery and care roles for oiled wildlife are typically conducted and managed by the OWCN, which is administered by the UC Davis Wildlife Health Center. In addition, the OSPR Administrator has a statutory mandate to "ensure that, as part of the response to any significant spill, biologists or other personnel are present and provide any support and funding necessary and appropriate for the assessment of damages to natural resources and for the collection of data and other evidence that may help in determining and recovering damages." (Government Code Section 8670.7 (g)(2)). This Plan does not specifically address Natural Resource Damage Assessment.

More recently, in 2008, AB 2911 (Wolk) enacted a comprehensive Inland Oil Spill Response and Clean-up program within OSPR, similar to what currently exists in law for marine oil spills, and it enhanced the State's capability to conduct search, rescue and treatment of oiled wildlife during spill response by providing additional funding specifically for oiled wildlife search and collection rescue efforts.

3.2 Natural Resource Trustees for Wildlife

Pursuant to Fish and Game Code Sections 1802 and 711.7, Department of Fish and Game is the lead state trustee agency for fish, wildlife, and their habitats. Other state trustee agencies that may participate in Wildlife Branch decisions and response activities are:

- Department of Parks and Recreation;
- State Lands Commission (tide lands);
- Department of Water Resources;
- State Water Resources Control Board; and
- Regents of the University of California (on university lands).

Pursuant to OPA-90 and the Comprehensive Environmental Response, Compensation, and Liability Act (CERCLA), the Governor has delegated State trustee authority to the Director of the California Environmental Protection Agency and the Secretary of the Resources Agency for resources within their purview.

Federal trustee agencies that are most likely to participate in Wildlife Branch decisions and response activities are as follows:

- Department of the Interior
 - National Park Service
 - U.S. Fish and Wildlife Service
 - Bureau of Land Management
 - Bureau of Indian Affairs
 - Bureau of Ocean Energy Management
- Department of Commerce
 - National Oceanic and Atmospheric Administration
 - o National Ocean Service
 - Office of National Marine Sanctuaries
 - Office of Response and Restoration
 - National Marine Fisheries Service
- Department of Defense

The USCG and the US Environmental Protection Agency are not trustee agencies for natural resources, but are the lead Federal agencies during spill response (in marine and inland waters, respectively), thus they participate fully in Wildlife Branch decisions as parts of the UC.

In any spill, the responsible party or discharger is responsible to Federal and State resource trustees, to federally recognized American Indian tribes, and to foreign trustees, all of whom are empowered to enforce remediation and seek compensation for injuries to natural resources which have been caused by a discharge (40 CFR Part 300,

Subpart G, and California Govt. Code Section 8670.1 et seq. and Fish and Game Code Sections 2014 and 12016). Indian Tribes retain sovereign authority to manage wildlife resource issues within reservation boundaries. Consultation and coordination (typically through the UC Liaison) is necessary with Tribal governments whose lands may be impacted by an oil spill. Regardless of whether an oil spill occurs directly on Tribal lands or moves onto or through Tribal lands, coordination is required to develop appropriate wildlife response strategies to address Tribal concerns.

Trustee agencies influence the response methods used so that Wildlife Branch operations comply with each trustee's governing laws and their obligations to preserve and protect wildlife and habitat. During a spill response, the wildlife trustee agencies will advise the WBD about local wildlife resources, especially sensitive species or habitats, logistical consideration, and other issues that arise.

Within waters of the State (typically within 3 nautical miles of shore), OSPR will respond and typically lead Wildlife Branch operations. In addition, OSPR may respond to spills outside State waters if the spill threatens State waters, if the spill threatens wildlife under the trusteeship of the State, if the potential responsible party is a State-regulated entity, or if OSPR is requested to assist by the USCG, USFWS, or NMFS. Wildlife Branch operations could potentially occur outside waters of the State with no involvement from OSPR.

3.3 Interagency Agreements Regarding Joint Response Activities

In an effort to provide a more efficient and coordinated response, principal Federal and State fish and wildlife trustees have signed cooperative agreements clarifying response roles for spills of oil and other toxic substances. Most of these agreements can be found on the OSPR website at: www.dfg.ca.gov/ospr/wild-response.aspx and others can be found on the Regional Response Team Region IX website (www.rrt9.org) and the Pacific States-British Columbia Oil Spill Task Force website (www.oilspilltaskforce.org). Following is a synopsis of the agreements.

The "Memorandum of Understanding Designating California Department of Fish and Game as Primary Contact for Fish and Wildlife Issues in the Event of Oil or Toxic Substances Spill within the State of California" (1988) acknowledges that USFWS and DFG share trustee responsibilities for endangered species, migratory birds and migratory fishes. This document directs DFG to designate a primary contact person for support of the UC regarding fish and wildlife issues in California during oil spill response. The stated duties of this person are to:

- Advise on and coordinate activities related to fish and wildlife problems and issues related to the spill;
- Advise and direct efforts to minimize injury to wildlife; coordinate efforts to recover and care for oiled wildlife;
- Immediately contact USFWS and maintain communication with USFWS (see Appendix I(a) for contact information); and

• Adhere to conditions of federal and State wildlife permits.

These duties correlate directly with the responsibilities of the WBD.

The DFG entered into a similar agreement ("Memorandum of Agreement Between the California Department of Fish and Game Office of Oil Spill Prevention and Response and the National Marine Fisheries Service Southwest Region Regarding the California Marine Mammal Stranding Network and the Oiled Wildlife Care Network" 1997) with National Marine Fisheries Service (NMFS) to govern the rescue and rehabilitation of pinnipeds (seals and sea lions), cetacea (dolphins and whales), and sea turtles. This MOA gives specific instructions for coordinating with NMFS about dead and live marine mammal recovery or capture, rescue attempts, transportation, rehabilitation, and Marine Mammal and Sea Turtle Stranding Reports.

The primary purposes of the agreement with NMFS are: (a) to ensure that pinnipeds, cetaceans, and sea turtles affected by oil spills in marine waters of the State receive the best achievable treatment; and (b) to ensure the collection of sound biological and chemical data on such affected resources. The agreement ensures consistency with NMFS guidelines and protocols on the rescue and release of live-stranded pinnipeds, cetaceans, and sea turtles and incorporates them into the OWCN protocols for response, rescue, rehabilitation medical treatment, and eventual release of these animals, as outlined in the NMFS/OSPR Contingency Plan (Attachment A of the MOA). Other conditions include:

- The use of rehabilitation facilities that are members of both the California Marine Mammal Stranding Network and the OWCN, to the extent possible;
- Cooperative information and data exchange programs; and
- The collaborative development of training materials.

The Bureau of Land Management and the State of California signed a Memorandum of Understanding (2000) that pertains to collaborative management of the California Coastal National Monument (islands, rocks, exposed reefs and pinnacles above mean high tide within 12 nautical miles from shore). Under this MOU, the State conducts day-to-day management of the Monument (including protection of nesting birds), but the BLM has ultimate legal responsibility for the area.

In addition, Memoranda of Agreement between the Minerals Management Service (now the Bureau of Ocean and Energy Management) and OSPR (1995) and between the USCG and OSPR (1993) call for cooperation of these agencies with regards to information sharing, and spill preparedness, prevention, and response. For response, all parties agree to mutual notification and to reliance on the UC for approval of response actions.

Because oil spills can cross state and national borders, agreements pertaining to California have been entered into with all the western states, British Columbia and Mexico. The states of Alaska, California, Hawaii, Oregon, and Washington, and the

Province of British Columbia entered into a Memorandum of Cooperation in June 2001 (i.e., Pacific States/British Columbia Oil Spill Task Force). This Memorandum was developed to ensure effective coordination and resource sharing between the states and British Columbia in the event of a spill. International cooperation during spill responses is also enabled by the MEXUSPAC, an accord signed by the United States and Mexico. This accord also includes information needed for spill responders to cross the international border, and information on potentially transporting oiled wildlife back into the United States.

3.4 Compliance with Federal and State Wildlife Regulations

There are three Federal laws (discussed below) for the protection of wildlife that are relevant to spill response: the Migratory Bird Treaty Act, the Marine Mammal Protection Act, and the Endangered Species Act. In addition, the Bald Eagle Protection Act protects Bald Eagles and Golden Eagles, but would rarely be relevant to spill response activities.

The WBD will ensure that activities of the Wildlife Branch are in compliance with Federal laws, including implementation of all measures outlined in MOUs/MOAs and other agreements. In addition, the WBD will assist the Environmental Unit of the Planning Section to help ensure that laws and agreements pertaining to wildlife are complied with during other aspects of spill response.

3.4.1 Migratory Bird Treaty Act

The Federal Migratory Bird Treaty Act (MBTA) prohibits anyone without a permit from pursuing, hunting, killing, possessing, or transporting (or attempting to do any of these things) most native birds in the United States. The MBTA applies to live and dead birds, and active nests (nests with eggs or chicks). The trustee agency overseeing the MBTA is the USFWS.

The OWCN, as well as key OWCN rehabilitation partners, holds a Migratory Bird Rehabilitation Permit that allows for personnel (including volunteers) working under OWCN to collect birds during oil spills. This includes dead birds and live oiled birds, as well as live un-oiled birds that may be captured "for the purpose of removing them from imminent danger." No federal permit is required for non-lethal deterrence (hazing) of migratory birds. Birds captured or collected must be reported to the USFWS, and any birds listed under the Federal Endangered Species Act must be reported within 24 hours. Disturbance related to spill response activities that would result in loss or abandonment of nests is not covered under the Migratory Bird Rehabilitation Permit; such disturbance should be avoided.

3.4.2 Marine Mammal Protection Act

The Marine Mammal Protection Act (MMPA) prohibits the take of marine mammals (including pinnipeds, cetaceans, and sea otters); "take" is defined under the MMPA as

"to harass, hunt, capture, kill or collect, or attempt to harass, hunt, capture, kill or collect." Under Section 109(h) of the MMPA, Federal, State and local government officials, or designees of the relevant Secretaries of the Departments of the Interior and Commerce, may take marine mammals during the course of official response duties if such taking is for the protection or welfare of the mammal, the protection of public health and welfare, or the non-lethal removal of nuisance animals. Other exemptions to the take prohibition that are relevant to oil spill response include activities conducted under a permit or agreement issues by NMFS.

The DFG has a Memorandum of Agreement with NMFS regarding the California Marine Mammal Stranding Network (which is part of the National Marine Mammal Health and Stranding Response Program), as described above. Under this agreement, NMFS recognizes that the OSPR and the OWCN will participate in oiled wildlife response in California, with a mutual flow of information with NMFS via the California Marine Mammal Stranding Coordinator. The OWCN uses trained members and approved Stranding Agreement holders of California's Marine Mammal Stranding Network for collection and rehabilitation of marine mammals. The MOA contains specific instructions for coordinating with NMFS regarding dead and live mammal sightings and/or capture and provides directives for submitting Marine Mammal Stranding Reports. This agreement also includes sea turtles, which are not protected under the MMPA but which are managed by NMFS if found in water. Sea otters are not addressed in this agreement, as they are managed by the USFWS; response for sea otters is addressed separately in the Sea Otter Contingency Plan (Appendix II), which calls for close cooperation between DFG and USFWS.

The MMPA and the MOA between NMFS and the CDFG do not allow for disturbance or take of marine mammals or sea turtles incidental to aspects of spill response other than wildlife recovery. Permit 932-1905/MA-009526, issued jointly by the NMFS and USFWS to the Marine Mammal Health and Stranding Response Program allows members of the Marine Mammal Stranding Network to incidentally take marine mammals during emergency response; this permit specifically allows "close approach" to marine mammals, and "hazing away from harmful situations." Other incidental disturbance during spill response may be covered under the MMPA, allowing take by government agency employees or designees, or would be addressed through a consultation with NMFS during the spill response.

3.4.3 Federal Endangered Species Act

The Federal Endangered Species Act (FESA) prohibits take of species listed as Threatened or Endangered under the Act. "Take" under the FESA is defined as "to harass, harm, pursue, hunt, shoot, wound, kill, trap, capture, or collect, or to attempt to engage in any such conduct." The USFWS oversees permitting authorization issues for the allowed take of listed terrestrial species, non-marine fish, birds, and sea otters; NMFS oversees permitting authorization of the allowable take of other marine mammals, sea turtles (in water), and marine and anadromous fishes. In 2001, the USFWS and other Federal agencies signed an MOU regarding oil spill planning and response activities related to the FESA. This MOU recognized that oil spill response is a Federal action, and thus is subject to Section 7 of the FESA, which involves inter-agency consultations regarding Threatened and Endangered Species. The MOU includes guidelines for pre-spill planning (including protocols for listed species, as included in this Plan) and guidelines for emergency Section 7 consultations during and after spill response. As discussed above, the "Memorandum of Understanding Designating California Department of Fish and Game as Primary Contact for Fish and Wildlife Issues in the Event of Oil or Toxic Substances Spill within the State of California" acknowledges that USFWS and DFG share trustee responsibilities for endangered species in California.

In California, the OWCN's Migratory Bird Rehabilitation Permit authorizes recovery, temporary possession, transport, and rehabilitation of oiled Threatened and Endangered bird species. In addition, the DFG has a cooperative agreement with the USFWS pursuant to Section 6(c) of the FESA. This agreement allows any employee or agent of the DFG to take listed species if such action is necessary to aid a sick, injured, or orphaned specimen (among other things). Additionally, in regulations issued under the FESA Section 4(d) for Threatened species including green sturgeon and several DPS of anadromous fish, take in an emergency situation may be allowed (see 65 FR 42422 and 75 FR 30714). To aid in minimizing potential impacts to Threatened and Endangered bird species that could be encountered during spill response, special protocols have been established for key species, such as snowy plovers (Appendix II).

Sea otters, managed by the USFWS, are covered under this agreement, and are also addressed separately in the Sea Otter Contingency Plan (Appendix II). The agreement between DFG and NMFS for other marine mammals and sea turtles does not include explicit coverage for species listed under the FESA. For issues related to take of listed pinnipeds, cetaceans, or sea turtles, the WBD should work with the California Marine Mammal Stranding Coordinator and/or other NMFS personnel to facilitate a FESA Section 7 Emergency Consultation.

The FESA does not specifically authorize deterrence and preemptive capture of endangered species during oil spill response (although as noted previously, members of the California Marine Mammal Stranding Network may "haze" marine mammals, including species listed under the FESA). The Wildlife Branch, in consultation with the appropriate trustee agencies, will develop response strategies, if appropriate, for deterrence and preemptive capture of listed species for a specific spill incident. Take of listed species resulting from approved response actions will be deemed incidental to the primary action of the spill response and will be covered by the FESA Section 7 Emergency Consultation process, unless otherwise authorized by a permit.

3.4.4 State of California Wildlife Regulations

The California Endangered Species Act prohibits "take" of species listed as Endangered or Threatened by the State, or candidate species for listing. "Take" is defined by the

State as "hunt, pursue, catch, capture, or kill, or attempt to hunt, pursue, catch, capture, or kill." However, "possession or take of Endangered, Threatened, or candidate species by employees and agents of the Department for scientific, educational and management purposes, and for law enforcement purposes, is not prohibited" (14 CCR § 783.1); thus response activities for these species under the auspices of DFG are permitted.

Native wildlife in California are also protected under a variety of other regulations (e.g., DFG code 3500). The OWCN and key OWCN Member Organizations hold Wildlife Rehabilitation Permits issued by the State which allow them to temporarily collect and hold injured (as by oil) wildlife. Non-native restricted species cannot be released or transferred without written permission from DFG (14 CCR s 671).

For the safety of the public (as well as of wildlife), the California Code of Regulations prohibits members of the public from picking up disabled wildlife in a designated oil/toxic spill area (14 CCR s 679). Specifically, "no person may enter a Department designated oil/toxic spill area for the purpose of picking up disabled wildlife or transport or possess wildlife disabled by an oil spill or other spilled toxic substance unless that person has authorization from the Department."

Code of Regulations 14, subsections 817.02(i) and 818.02(i) state that spill contingency plans for marine facilities and tank vessels must either: 1) utilize the OWCN to meet oiled wildlife care requirements, or 2) describe procedures that clearly outline how oiled wildlife care will be provided, including equipment, personnel, and facilities.

3.5 Other Plans

The Plan for California is a portion of the RCP for Federal Region IX (California, Nevada, and Arizona). The RCP also contains a Fish and Wildlife and Sensitive Environments Plan (as required by the National Contingency Plan, or NCP); the Plan complements and expands upon the Fish and Wildlife and Sensitive Environments Plan. Each ACP in California refers to the RCP with respect to their required Fish and Wildlife and Sensitive Environments Plans.

At the national level, the USFWS has prepared two related plans, the Best Practices for Migratory Bird Care During Oil Spill Response (2003) and the Fish and Wildlife Service National Oil Spill Contingency Plan (2005). Both USFWS Plans can be viewed at: http://www.fws.gov/contaminants/. NMFS's Marine Mammal Health and Stranding Response Program has developed Marine Mammal Oil Spill Response Guidelines, available at: http://www.nmfs.gov/pr/pdfs/health/eis_appendixl.pdf. This Plan is compatible with those plans.

4. WILDLIFE BRANCH ORGANIZATION

In California, there are typically four Groups within the Wildlife Branch:

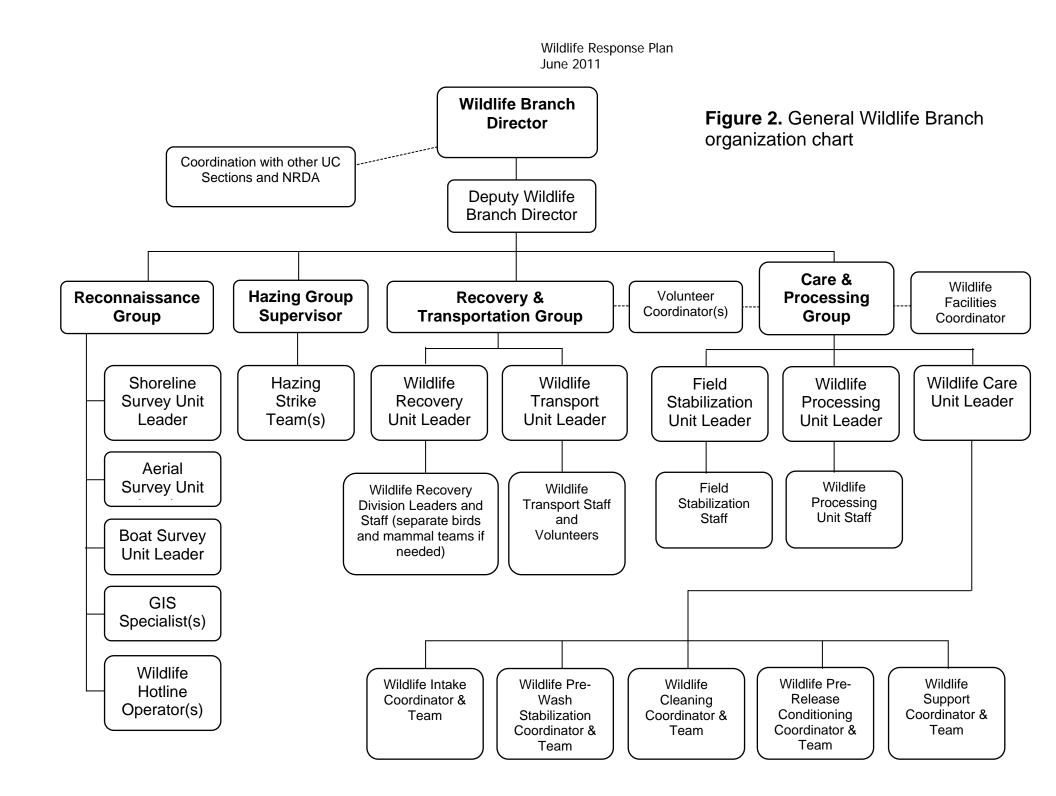
- Wildlife Reconnaissance (aerial, ground, and on-water reconnaissance of wildlife in the spill area);
- Wildlife Hazing;
- Wildlife Recovery & Transportation (search and collection); and
- Wildlife Care & Processing (rehabilitation and collection of animal evidence).

Figures 2, 3, & 4 show the relationship of these Groups within the Wildlife Branch. The duties of these Groups are described in detail below. Note that the Wildlife Branch structure in California is expanded beyond the two groups (Recovery and Wildlife Rehabilitation Center Manager) described in the NCP. Staffing of the Wildlife Branch is discussed in the next chapter (Chapter 5).

For large catastrophic spills (e.g., a Spill of National Significance, or SONS), an Area Command with multiple Incident Command Posts may be established. In this case, the ICS structure of the Wildlife Branch would potentially be replicated for each ICP, with an Area Wildlife Branch Director overseeing and coordinating activities of each site-specific Wildlife Branch.

4.1 Wildlife Reconnaissance Group

Baseline information on the status and distribution of wildlife and sensitive habitats are important in assessing Resources at Risk and developing appropriate response actions. This information is available during a spill response from the Environmental Unit of the Planning Section (Resources at Risk Specialist). However, variations from historic baseline conditions due to daily and seasonal movements of birds and mammals necessitate rapid, real-time reconnaissance of wildlife concentrations in the spill area as well. Depending upon the size and type of the spill and the habitats involved, real-time data will be collected using aircraft, boat, and/or ground surveys (discussed below). During spills, reconnaissance will also include phone calls from the public reporting sightings of oiled wildlife. The Wildlife Reconnaissance Group Supervisor is responsible for collecting and compiling all wildlife reconnaissance information and passing this information on to the Recovery & Transportation Group Supervisor, the Planning Section, and other Groups in the Wildlife Branch in a timely manner. It is important that information on the distribution of oiled wildlife is communicated to the Wildlife Recovery & Transportation Group Supervisor on a regular basis. Reconnaissance activities should begin immediately, as appropriate, upon notification of a spill event.



The Wildlife Reconnaissance Group can include Aerial, Boat, and Shoreline Survey Units. The main objectives of reconnaissance surveys are to evaluate the numbers, species, and locations of animals that could be or have been impacted by the spill. This information will be used to help direct wildlife Recovery & Transportation teams, will be used by the Planning Section to develop response strategies that minimize adverse effects on wildlife, and will keep the Unified Command informed regarding potential impacts. Special protocols for activities within habitat for Clapper Rails, Snowy Plovers, and Least Terns are provided in Appendix II. In addition, special protocols have been developed for reconnaissance on the Farallon Islands (Appendix II). For entry on any public or private land, the appropriate land manager should be contacted (refer to ACP Planning Section, Site Summary Sheets for land manager/trustee information).

Experienced personnel are essential for effective wildlife reconnaissance. Observers should be able to identify species, behavioral characteristics, and be knowledgeable about local ecological factors. At a minimum, personnel conducting wildlife reconnaissance should be experienced at identifying species of marine mammals and California coastal birds and be able to determine at a distance whether a live animal is oiled. Local trustee agency personnel, such as local USFWS refuge biologists, can be extremely valuable for timely reconnaissance. For very small spills, Wildlife Reconnaissance Group teams may be integrated with Wildlife Recovery & Transportation teams. If specialized surveys for Threatened and Endangered species (including listed fish or invertebrates) are needed, additional wildlife specialists may be called in by the Reconnaissance Group Supervisor or WBD. These specialists will advise the Branch Director and the UC about threats to listed species, the locations and numbers of oiled animals, and the potential need for pre-emptive capture, hazing or other protection strategies.

For smaller spills, the Wildlife Reconnaissance Group Supervisor role may often be filled by the WBD or the Deputy WBD.

4.1.1 Wildlife Reconnaissance: Wildlife Hotline

For any spill that may involve moderate to large numbers of oiled wildlife, a Wildlife Hotline will be established to allow the public a means of reporting oiled wildlife.

Oiled Wildlife Hotline: 1-877-UCD-OWCN (1-877-823-6926)

This number (above) is maintained by OWCN 365 days a year. When there is no active spill response, a phone tree directs callers to various resources and allows callers to report miscellaneous oiled wildlife, to report a spill, or conduct oil spill drills. During a spill response, the number will be provided in press releases, and a Hotline Operator will be assigned to monitor the line. Information that should be noted by the operator includes:

- Date and time of call
- Caller's name and return phone number
- Date and time of observation
- Location of oiled animal(s), as specific as possible
- Type of animal (species, if known)
- Whether the animal is live or dead
- Whether the animal is in hand, on land or in the water
- What degree of oiling is visible
- If the animal is live, the behavior, and whether or not it appears to be catchable

The operator should request this information, and inform callers that they should not attempt to capture oiled wildlife themselves, for the safety of both the caller and the animal. The Hotline Operator should collate reports, and provide this information to the Reconnaissance Group Supervisor and (if directed by the Supervisor) to the WBD and the Recovery & Transportation Group Supervisor regularly (e.g., immediately, or every 30 minutes, depending on the number of reports).

The OWCN hotline number will be internally transferred to another live phone line as soon as the Wildlife Branch is activated. This number may be an OSPR phone line (the default), or the phone number for another organization or individual that will act as Hotline Operator. The Hotline Operator(s) may be any qualified individual, such as staff of a trustee agency or a qualified volunteer. Preferred qualifications include local area knowledge (e.g., local beach names) and some biological knowledge (appearance and behavior of common species). CalEMA or local Emergency Operations offices may be able to facilitate multiple parallel operators (facilitated through the UC Liaison Unit).

In addition, during larger spills, the Wildlife Reconnaissance Group Supervisor may want to establish a separate hotline number for members of the response team to report oiled wildlife (e.g., for clean-up crews or SCAT personnel to report oiled wildlife).

4.1.2 Wildlife Reconnaissance: Aerial Survey Unit

The Aerial Survey Unit Leader, who reports to Wildlife Reconnaissance Group Supervisor, is responsible for coordinating, conducting, and supervising aerial reconnaissance surveys of wildlife at the spill site and in areas at risk from the spill. This includes reporting observations to the WBD through the Wildlife Reconnaissance Group Supervisor, coordinating with the Air Operations Branch (typically through the WBD), and coordinating with other Trustees regarding any flight altitude restrictions.

Using a standardized protocol, the Aerial Survey Team will characterize the abundance, distribution, and species identities of on-water marine birds and mammals, in or near the spill area. This information is useful for helping direct response resources, both within and without the Wildlife Branch, and is particularly important for larger offshore spills. At present, OSPR has a contract with pre-trained experts at UC Santa Cruz to

perform aerial surveys for wildlife reconnaissance during oil spills. Any observers used for aerial reconnaissance for wildlife should have previous training regarding identification of marine birds and mammals from the air, and knowledge of proper standardized survey techniques. A DFG Partenavia Observer (P-68) airplane is usually used for these flights. While in the air or immediately after landing, oral summaries of bird and mammal observations are reported to the Group Supervisor who relays the information to the WBD, and electronic files are conveyed (e.g., via email) to the GIS Specialist who can prepare maps of survey results.

Current standardized protocols involve the use of two trained observers who each survey a 75-meter strip transect on either side of the plane, and a navigator who helps direct the pilot to appropriate transects and enters data called out by the observers into a real-time data entry and mapping program (dLog) on a laptop computer. Flights are conducted at an altitude of 60 m (200 ft.); low overflights of bird colonies and pinniped rookeries are avoided to prevent disturbance. Transect locations/layout will vary depending on the size and location of the spill (for more information on aerial survey methods, see the internal "OSPR Guidelines for Aerial Survey of Wildlife").

These flights complement, but do not replace, operational overflights for mapping oil (typically conducted by NOAA). It is also useful to have a qualified biologist participate in overflights for mapping oil, to report back on any large concentrations of wildlife. Although these flights are typically conducted at higher altitudes (making species identification difficult), they may occur before the Aerial Survey Team has arrived on site. Helicopter overflights may also be useful for locating concentrations of oiled wildlife on shorelines with difficult coastal access.

4.1.3 Wildlife Reconnaissance: Boat Survey Unit

The Boat Survey Unit Leader, who reports to Wildlife Reconnaissance Group Supervisor, is responsible for coordinating, conducting, and supervising boat reconnaissance surveys of wildlife at the spill site and in areas at risk from the spill. The Unit Leader reports observations to the Group Supervisor who relays the information to the WBD.

Boat-based surveys complement aerial surveys for wildlife and boat-based Recovery & Transportation field work. Boat-based surveys are not always needed, but can be useful if fog or airport airspace prevents aerial surveys from occurring. Boat based surveys can also provide more accurate estimates of abundance than aerial surveys if line-transect methods are used (e.g., standard practice for Marbled Murrelets), and can be used to search for oiled wildlife on shorelines not accessible by land. Dedicated reconnaissance surveys can cover a larger area than boat-based Recovery & Transportation, whose focus is on collecting oiled wildlife.

Exact survey methods will vary on a case-by-case basis. Observers will collect information on species present and their location and condition (live, dead, oiled, and unoiled); basic weather and sea conditions; and any other notable information that may

be useful to response efforts. Upon survey completion, or during the survey if appropriate, survey results should be transmitted to the Wildlife Reconnaissance Group Supervisor.

In some cases, boat reconnaissance survey teams may also collect dead wildlife and catchable live oiled animals (usually, and preferably, this is a Wildlife Recovery & Transportation Group duty). If this is a designated team assignment, personnel on board must have the necessary minimum qualifications, along with specialized training and equipment needed to capture animals that might be found. Otherwise, sightings of recoverable wildlife must be relayed to the Wildlife Recovery & Transportation Group Supervisor for immediate follow-up and coordination with the Wildlife Recovery & Transportation Group.

Boat reconnaissance surveys would most likely be conducted by contracted experts or resource agency personnel. The survey methods, survey route, and transect design are established just prior to the survey to accommodate the specific areas, issues, and species of concern for a particular spill. In all cases, at least one member of the team must be qualified to operate the boat, given the habitat, weather, and sea conditions. Other personnel must be qualified to observe and identify wildlife and determine oiling status. Depending on the boat and search area, two persons are a minimum crew. However, an optimal and preferable boat crew has three people for safety and search efficiency. The WBD can arrange for acquiring the proper survey craft through the Logistics Section.

4.1.4 Wildlife Reconnaissance: Shoreline Survey Unit

The Shoreline Survey Unit Leader, who reports to Wildlife Reconnaissance Group Supervisor, is responsible for coordinating, conducting, and supervising shoreline wildlife reconnaissance operations, which includes reporting observations to the Wildlife Branch Director through the Group Supervisor to aid in response strategy development. Duties also include coordinating with the other trustee agencies and land managers.

The Reconnaissance Group Supervisor or Shoreline Survey Unit Leader will provide assignments and reporting instructions. Survey teams should be provided with the Shoreline Wildlife Reconnaissance Form (Appendix III) that will be used to track survey effort as well as findings. GPS receivers should be used to record locations of survey beginning and end points, survey transect routes, and locations of oiled animals. Photo documentation is also useful. During moderate-sized spills, survey teams should consist of a minimum of two people for safety and to expedite the surveys. Reconnaissance teams should not collect any live or dead wildlife, to expedite surveying a large area quickly.

Walking beaches on foot is the most common and most effective method for locating wildlife with little disturbance. However, depending on the terrain and the size of the area to be covered, four-wheel drive vehicles or ATVs can also be used effectively to reduce survey or search time. Prior to authorizing any activities using vehicles for

surveys or collections, the WBD must obtain authorization from appropriate trustee agencies and/or land owners and abide by special guidelines for Snowy Plovers and Least Terns (Appendix II) and other listed species if appropriate. Because motorized vehicles may haze animals back into the water, caution and planning must be exercised. There should be close coordination with the Recovery & Transportation Group to avoid unintentional hazing of injured wildlife by the Reconnaissance Group.

Because oiled wildlife often do not show up on shore within the first 24 hours after a spill, Recovery & Transportation personnel can often be used for the Reconnaissance Group initially, before transitioning to Recovery & Transportation as more oiled animals come ashore.

4.2 Wildlife Hazing Group

Wildlife hazing is intended to minimize injuries to wildlife by attempting to keep animals away from oil and/or cleanup operations. Hazing activities must take place only under the authority and oversight of trustee agencies, in coordination with the UC. The WBD or Hazing Group Supervisor will make the recommendation to haze to the UC. The recommendation will be guided by site-specific and species-specific factors present at the time of the spill, and availability of proven hazing techniques. Hazing contractors (or other hazing personnel) must be properly trained in the use of hazing equipment, and must use appropriate PPE and other safety precautions, per the Site Safety Plan.

Staffing of the Hazing Group is currently provided by the OWCN, under contract to OSPR. Hazing activities, observations, and results are to be reported to the WBD. The WBD will then pass this information on to the Planning Section's Environmental Unit Leader and to the UC.

Hazing usually includes deployment of acoustic or visual hazing devices. For details regarding hazing, refer to Section 6.3 and to the *Bird Hazing Manual: Techniques and Strategies for Dispersing Birds from Spill Sites,* published by OSPR and U.C. Davis (available online at: http://anrcatalog.ucdavis.edu/Items/21638.aspx).

4.3 Wildlife Recovery and Transportation Group

Recovery &Transportation of oiled wildlife involves collecting dead and capturing live animals and transporting them to processing centers. Wildlife collection by any agency or organization must be conducted under the direction of the WBD and the UC. Their activities must comply with agreements and permits from the appropriate management agencies (e.g., DFG, NOAA-NMFS, and USFWS; see 14 CCR 679(d)).

Recovery & Transportation personnel are drawn from OWCN member organizations, OSPR, other state and federal trustee agencies, and approved contractors. Although not preferable, for very small spills, Wildlife Recovery & Transportation teams may be integrated with Wildlife Reconnaissance Group teams. Detailed guidelines for wildlife Recovery & Transportation, updated on a regular basis, can be found in the internal OSPR Wildlife Operations Handbook.

Specific duties of the Recovery & Transportation Group Supervisor include (but are not limited to):

- Overseeing all activities and safety of the Recovery & Transportation Group;
- Staffing the Recovery & Transportation Group (see Figure 2 and Table 1 for ICS positions);
- Ensuring that members of the Group have read and signed the Site Safety Plan and are following proper safety protocols (e.g., wearing of PPE, if appropriate);
- Ensuring that members of the Group have the proper training for wildlife Recovery & Transportation, including protocols for collection of pertinent data;
- Developing communication protocols, including morning and evening briefings, and ensuring that Field Units have proper communication equipment such as mobile phones and/or two-way radios;
- Ensuring that field teams have the proper equipment, including PPE, nets, search effort reporting forms, GPS units, and animal carriers;
- Coordinating with local land managers and other trustee agencies (typically through the WBD);
- Providing information to Recovery & Transportation field teams on protocols to avoid collateral damage to sensitive species or habitats (see Appendix II); and
- Providing timely information to the WBD on the status of Recovery & Transportation activities.

The Recovery & Transportation Group is typically based at the Field Stabilization trailer(s) or other staging area (see Section 4.4.1). This staging site will act as a check-in and check-out site for staff, a staging area for capture equipment, and a site for personnel decontamination. The Recovery & Transportation Group Supervisor and/or the WBD can coordinate with local land managers to locate appropriate staging areas.

4.3.1 Recovery & Transportation: Field Methods

Once animals have become oiled, habitat-specific and species-specific strategies to recover and remove oiled/debilitated live animals and all dead wildlife are required. Under the direction of the Recovery & Transportation Group Supervisor, systematic surveys for collecting affected wildlife should be carried out several times per day, including at least one survey as early as is safely possible after dawn. Successful captures not only depend on the condition of the animal, but also on the training and experience of the handler, along with techniques and equipment used. The OWCN has developed detailed internal Recovery & Transportation Policies and Procedures (see internal OSPR Wildlife Operations Handbook). These detailed guidelines are provided to staff and agency personnel that have conducted an approved OWCN training; all Recovery & Transportation personnel should receive this training.

Surveys are often conducted on foot or by boat, however, the use of ATVs and fourwheel-drive trucks can expedite searches. Special considerations pertaining to collateral injuries to animals and habitat must be taken into account when using vehicles, or when surveying in wetlands on foot, or on beaches that may support nesting Snowy Plovers or Least Terns (Appendix II).

Each team should consist of at least two people, and should be outfitted with the resources and equipment necessary to complete its assignment. At a minimum, the team should have proper PPE, long-handled nets, bird transport boxes, and use a Beach Search Effort Log (Appendix III) to document areas searched. GPS receivers should be used to mark locations of each survey's beginning and end points, locations where animals are collected or captured, and to locate where photos were taken.

It is important that dead animals are collected, documented, and held until disposal is approved by the trustees. The prompt removal of dead oiled animals from the environment can be critical to minimize the effects of secondary oiling such as poisoning of predators and scavengers. While conducting beach surveys and/or capturing wildlife during a response, it is not always feasible, reliable, or practical to attempt to discriminate between spill-related and non-spill-related casualties; thus all dead animals should be collected.

Recovery & Transportation Group personnel should provide on each animal transport container the following information (at a minimum):

- Collector's name (and phone number if not part of the Recovery & Transportation Group effort);
- Collection location: general name and GPS coordinates;
- The date the animal was recovered from the beach;
- The time the animal was *recovered* from the beach; and
- Species or known taxa (e.g., "gull") of animal.

Although the standard method for Recovery & Transportation of birds is capture on the ground with long-handled nets, various other techniques may be considered depending on conditions. For example, cannon nets may be considered for captures of large groups of birds (although there is a substantial collateral risk to birds from this technique), and boat-based dip-netting may be appropriate in some cases. The Recovery & Transportation Group Supervisor in coordination with the WBD will determine the most appropriate methods and will ensure that field recovery teams use the most appropriate methods for wildlife collection.

4.3.2 Recovery & Transportation: Marine Mammals

Typically during large oil spill events, a separate Oiled Marine Mammal Task Force (composed of members of the California Marine Mammal Stranding Network acting within the OWCN) will respond to reports of live or dead oiled marine mammals.

However, during smaller events and/or where minimal risk of oiling exists to marine mammals, filed teams deployed to collect oiled birds can conduct initial observations, and a small number of marine mammal-specific teams can be deployed without initiating a separate Task Force. Standard protocols will be used to capture/collect marine mammals, in coordination with the NMFS Marine Mammal Stranding Network Coordinator. Dead marine mammals encountered by Oiled Bird Task Force personnel will be reported to the Recovery & Transportation Group Supervisor, who will assign Oiled Mammal Task Force personnel to collect the animal, or (if the animal is too large to collect) will coordinate with the Wildlife Care & Processing Group Supervisor to deploy a field Processing Team to collect either information/evidence from the carcass as appropriate.

The WBD and the Recovery & Transportation Group Supervisor should evaluate need for marine mammal capture on a case-by-case basis in consultation with those trustee agencies that have specific regulatory authority: USFWS (sea otters), NMFS (cetaceans and pinnipeds). Specific instructions for coordinating with NMFS regarding dead animal recovery and live mammal capture can be found in the MOA with NMFS (in the OSPR Wildlife Operations Handbook and at: www.dfg.ca.gov/ospr/wild-response.aspx) which includes, as an attachment, the contingency plan for response to pinnipeds, cetaceans, and sea turtles. A Marine Mammal and Turtle Stranding Report must be submitted as soon as possible following capture and transport of live mammals and within 24 hours (if feasible) for dead marine mammals and sea turtles.

Southern sea otters are a special case because they are extremely susceptible to oil and they are a Federally-listed species. Capture and treatment of sea otters is addressed separately in the Sea Otter Oil Spill Contingency Plan (Appendix II). In California, sea otters will generally be captured by crews led by Federal or State trustee agency personnel. Sea otters that are not visibly oiled and are not displaying abnormal behavior will not be intentionally captured unless there is a substantial risk of oiling. Under dire circumstances, preemptive captures of animals at risk of oiling may be considered, if approved by the UC and adequate facilities for transport and holding are available.

4.3.3 Recovery & Transportation: Wildlife Transportation Unit

The Wildlife Transportation Unit Leader arranges transportation of wildlife from the field, from the stabilization trailer (if used), or from secondary care facilities to the primary care facility. This Unit Leader works closely with the volunteer coordinators to find volunteer drivers. The Wildlife Transportation Unit Leader reports to the Recovery & Transportation Group Supervisor.

Transport of oiled wildlife from the field to the stabilization trailer/facility, and/or to the primary care facility should be done as quickly and efficiently as possible. However, if a long transport is needed, animals should be checked on periodically during transport, and if needed, provided hydration and nutrition. The interior of the transport vehicle should be maintained comfortably warm if animals are hypothermic, or purposefully

cooled if they are hyperthermic; the Field Stabilization Unit Leader and/or the Wildlife Transportation Unit Leader will advise transporters as to appropriate temperature control. Vehicles should be kept as quiet as possible (i.e., radios or stereos turned off, voices kept low). Drivers should ensure adequate ventilation for themselves to reduce exposure to fumes; fresh air vents should be open and directed at drivers' and passengers' faces. Transportation vehicles should be protected from oil contamination by lining animal holding areas (cargo areas and/or seats) with impermeable plastic. Oiled plastic should be disposed of in an oily waste container at the R&T staging area, stabilization trailer, or care facility. Carriers (either cardboard or plastic pet carriers or plastic sky kennels) should be placed in the vehicle so that the boxes are level, and should be positioned so that there is space between each box to allow adequate ventilation. Carriers should be large enough to allow the animal to maintain as normal a posture as possible. At no time should oiled birds be transported in vehicles with children (under 18 years old) or other animals (i.e., pets, especially other birds).

At no time should oiled birds be transported in open-air trucks. Cargo vans, passenger vehicles or trucks with camper shells (if appropriate ambient temperature exists) should be used. Transport of oiled marine mammals or turtles will be arranged by the responding OWCN/California Marine Mammal Stranding Network member organization using appropriate species-specific protocols. Transportation protocols of other animals (e.g., fishes) will be determined as needed.

Transporters must ensure that data are transferred as well as the animals. This includes information related to animal capture (see above) and Chain of Custody forms if required (e.g., for mammals). Transporters should maintain communication (e.g., via cell phone) with the Wildlife Transportation Unit Leader. At a minimum, the transporter should notify the Unit Leader when he/she departs the field site or stabilization unit with oiled wildlife, and when he/she arrives at the stabilization unit or primary care facility. The Wildlife Transportation Unit Leader should notify the primary care facility of estimated time of arrival of oiled animals transported from the field.

4.4 Wildlife Care & Processing Group

The Wildlife Care & Processing Group within the Wildlife Branch has three Units: Field Stabilization, Wildlife Care, and Wildlife Processing. The Field Stabilization Unit provides triage in the field prior to transportation to a primary care facility. The Wildlife Care Unit ensures that wildlife exposed to petroleum products receive the best achievable care by providing access to veterinary services and to rehabilitation centers. The Wildlife Processing Unit ensures oiled animals are fully evaluated and data are captured, so the UC can obtain oiled wildlife statistics used for a variety of purposes, such as response strategy development and media updates. The OWCN Volunteer Coordinator and Facility Coordinator also work under this Group. This Group is directed by the Wildlife Care & Processing Group Supervisor who reports to the WBD or (if activated) the Deputy WBD.

Depending on the size of the spill, Live Animal and Dead Animal Strike Teams can be

formed to improve triage and stabilization capabilities for the live animals. Dead animal strike teams would focus on documentation, sample collection, and potential necrospsy of dead animals. Live animal strike teams would initially begin documentation and sample collection, then transfer live animals to the Wildlife Care Unit for full medical evaluations.

For exceptionally large spills in which rehabilitation centers may be overwhelmed, the Wildlife Care & Processing Group Supervisor, in consultation with the WBD and the UC, may implement protocols for triage and potential euthanasia of some animals, to maximize survival of as many animals as possible and maximize survival of special-status species. In the case of cleaned animals that require prolonged time to recover, transport to long-term care facilities may be considered (particularly for marine mammals).

Specific duties of the Wildlife Care & Processing Group Supervisor include (but are not limited to):

- Activating and maintaining wildlife stabilization, processing, and primary care centers during a response (permanent wildlife rehabilitation facilities are located throughout the State see Figure 3 and Table 2);
- Staffing necessary roles in the Group and ensuring that proper safety protocols are followed by everyone working in the Group;
- Working with the Wildlife Recovery & Transportation Group Supervisor to coordinate activities and ensure transportation to established treatment centers for oiled animals;
- Overseeing stabilization activities in the field, following procedures detailed in the OWCN Protocols for the Stabilization and Transportation of Oil-Affected Birds;
- Receiving and processing dead and live wildlife, which includes collecting and securing necessary evidentiary (feather, fur, carapace swab, and/or tissue) samples from all animals, following the detailed procedures outlined in the OWCN Processing Unit Guidelines;
- Coordinating combined resources and capabilities of all OWCN member organizations to provide optimal treatment and rehabilitation services, following detailed OWCN Protocols for Care of Oil-Affected Birds and Marine Mammals.
- Keeping the UC updated (through the WBD) with status of animals (number, type, species, locations, and disposition of oiled wildlife.
- Coordinating release of rehabilitated wildlife, including communication of this information to the UC (through the WBD); and
- Updating WBD (or Deputy) on activities at least daily.

4.4.1 Care & Processing: Field Stabilization Unit

If necessary, OSPR or OWCN mobile veterinary laboratories and animal care trailers can be dispatched to the field so veterinarians and staff can perform preliminary examinations and stabilize wildlife prior to their transport to the rehabilitation facility. In addition, smaller wildlife rehabilitation centers can be used as stabilization sites and temporary stabilization centers can be set up using temporary structures.

The Field Stabilization Unit Leader oversees activities at the stabilization trailer(s) and/or other stabilization facility(ies). These facilities are set up to provide triage stabilization to wildlife that is recovered in the field before transportation to a primary care facility. Stabilization typically includes warming (or some cases cooling) oiled animals to stabilize body temperature, and providing fluids and nutrition. Detailed protocols are maintained internally by OWCN. A field stabilization facility can also act as a staging area for transportation of wildlife, and for Wildlife Recovery & Transportation teams to check in, check out, access equipment, and dispose of contaminated equipment or PPE. The WBD can help to locate the Field Stabilization Unit through coordination with local agencies and land managers.

The Stabilization Unit Leader is responsible for developing a plan for effective and efficient stabilization of wildlife (through activation of one or more trailers or facilities), for making staffing recommendations to the Wildlife Care & Processing Group Supervisor, for overseeing all activities at the facility(ies) including collection and collation of field data, and for ensuring that the stabilization trailer/facility(ies) is/are stocked with necessary supplies to provide appropriate care for wildlife. The Stabilization Unit Leader reports to the Wildlife Care & Processing Group Supervisor, but works closely with the Transportation Unit Leader to plan transportation of wildlife from the stabilization trailer/facility to the primary care facility on a timely basis. Close coordination between the Field Stabilization Unit Leader and the Wildlife Recovery & Transportation Group Supervisor is also required.

4.4.2 Care & Processing: Wildlife Care Unit

The Wildlife Care Unit Leader is responsible for examining, cleaning, and rehabilitating live oiled wildlife, and coordinating the release of rehabilitated wildlife. To provide optimum treatment and rehabilitation services, the Unit coordinates the combined resources and capabilities of all activated OWCN member organizations. Specific specialized protocols for care of oiled animals are not addressed here; the OWCN maintains specific protocols for animal care reflecting the most current information on wildlife care.

Oiled Wildlife Task Forces (e.g., Oiled Bird and Oiled Marine Mammal Task Forces) may be assembled and disassembled as necessary within the Care Unit, based on classes of animals either affected or predicted to be affected. Each Task Force Leader is responsible for receiving live oiled animals requiring extended care and treatment at established treatment centers, recording essential medical information, conducting triage, stabilization, treatment and rehabilitation.

The Wildlife Care Unit typically includes five sub-units shown in Figure 2: Wildlife

Intake, Pre-Wash Stabilization, Cleaning, Pre-Release Conditioning, and Support. In very small spills, the Wildlife Intake sub-unit can assume all live and dead processing duties following the same procedures used by the Wildlife Processing Unit. In moderate-sized events, Intake can process live animals, leaving dead animal processing to the Processing Unit. However, in large-scale spills, live and dead animal processing may be accomplished through the Wildlife Processing Unit with the establishment of Live and Dead Animal Processing Strike Teams. Specific protocols for this sub-unit and the other sub-units of the Wildlife Care Unit are maintained in internal OWCN guidelines.

Birds are the most abundant wildlife taken in at primary care facilities. They are often treated and released within three weeks of capture, once they meet pre-established physiological and behavioral milestones specified by the detailed OWCN protocols. However, time in care depends many different factors, including (but not limited to) spill location, type of oil involved, how oil affects different species, pre-existing injuries, seasonal conditions, and other logistical concerns. When rehabilitated animals are ready for release, clean, non-oiled release sites should be chosen after consulting the appropriate trustee agency or agencies and the Environmental Unit of the Planning Section (typically through the WBD). While exceptions can be made during spill emergencies, some agencies have specific requirements or policies regarding releasing animals on their properties. For example, trustee agencies, such as California State Parks or National Marine Sanctuaries, may only allow the release of an animal on their property if that animal was captured from the subject area or if there has been a determination that the release will not be detrimental to the ecosystem. As a part of spill response actions, birds and mammals are banded or tagged and, in some cases, fitted with telemetry equipment for post-release monitoring.

OWCN primary care facilities (Table 2) are typically used for wildlife rehabilitation during oil spills in California. Primary care facilities can be expanded if needed (e.g., with additional outdoor tents and pools), and additional temporary facilities can be created. Any veterinary facilities used for oil spill response must meet minimum space requirements and incorporate all required aspects of wildlife treatment and rehabilitation. An ideal facility should include:

- Security Plan (restricted public access);
- Areas for intake, physical exam, and evidence processing that can be easily cleaned and disinfected;
- Locked storage for animal carcasses and data;
- A veterinary hospital with isolation capabilities;
- Indoor wildlife housing and caging;
- Food storage and preparation facilities;
- Animals washing and rinsing areas;
- Indoor drying pens;

- Outdoor pool and pen areas;
- Pathology/necropsy facilities;
- Restroom, eating and volunteer training facilities;
- Administrative offices with multiple phone and fax lines and conference space;
- General and secured storage;
- Access to a large parking area; and
- Adequate ventilation, hot and cold water, and climate control.

Typically, spill response is focused only on native wildlife. Non-native wildlife (introduced or invasive, hybrid, feral or peri-domestic animals) may be collected and treated during spill response only if:

- Care of non-native animals does not detract from care of native wildlife during the current spill response;
- Non-native animals are not released back into the environment (see below);
- Animals will not be included in oiled wildlife logs and/or documentation/evidence; and
- Costs associated with non-native wildlife care will not be borne by the response unless specifically authorized by the UC.

Exceptions to the second condition above (release of non-native animals) may be made only as specifically directed by the UC with concurrence from DFG. In the case of nonnative restricted species under CRC Title 14 Section 671, these species will not be released or transferred without written permission from DFG.

To guide the Wildlife Care Unit in the treatment of remaining animals, necropsies on selected animals may be desired and conducted by wildlife veterinarians or pathologists during a spill response. However, the WBD or his designee must obtain pre-approval from the UC for such examinations. Appropriate Federal trustee agencies (USFWS or NMFS) should also be consulted regarding necropsies during spill response. Necropsies may be important in identifying pathogens in captivity-related diseases, to help guide corrective actions in wildlife care. In addition, in the case of marine mammals and sea turtles, necropsies may be desired to determine whether apparently un-oiled animals ingested or were otherwise harmed by petroleum product.

4.4.3 Care & Processing: Wildlife Processing Unit

The Wildlife Processing Unit Leader, who reports to the Wildlife Care & Processing Group Supervisor is responsible for receiving, documenting, and storing all dead (and sometimes live) animals that have been collected, following detailed procedures outlined in the OWCN Processing Unit Guidelines. Wildlife processing is necessary to provide sufficient information to enable the UC to make timely and accurate statements concerning effects on wildlife, to help determine whether or not the animals collected are spill-related, and for injury determination. If provided in a timely manner, this information is also useful to help in directing Recovery & Transportation efforts. Timely information on the number of animals affected each day is typically one of the most pressing issues for the UC and the JIC.

The Processing Unit Leader is responsible for maintaining and reporting information on wildlife collected including number, type, species, locations, and disposition of oiled wildlife, using appropriate forms (Appendix III). Information must be provided daily to the Wildlife Care & Processing Group Supervisor, who collates this information in the Wildlife Branch Daily Report Form (Appendix III). The Wildlife Care & Processing Group Supervisor and WBD need to be briefed at least daily by the Processing Unit Leader. The Wildlife Processing Unit Leader may be the same as the Wildlife Care Unit Leader during small spills.

Ideally, all animals, live and dead, are transported to the primary care facility (or facilities, if there is a separate marine mammal facility), where the Processing Unit is based. Large dead marine mammals will typically be processed per California Marine Mammal Stranding Network and OWCN protocols *in situ* through deployment of a Field Processing team composed of trained and experienced marine mammal experts.

In most circumstances, only dead animals will be processed by the Wildlife Processing Unit. During such spills, all processing responsibilities for live animals will be absorbed by the Wildlife Care Unit and will follow the Live Animal protocols. However, during large-scale incidents, a Live Animal Strike Team and a Dead Animal Strike Team may be mobilized to effectively and efficiently process large numbers of animals. In these spills, multiple stations for processing may be needed and positions within each station include a manager, receiver, data collector, data recorder, photographer, and animal handler. In such instances a single person may fill several positions simultaneously.

In all spills, photographs must be taken and oil samples collected and preserved in case chemical fingerprinting of the oil becomes necessary. Species identification will be determined and oiling information documented. All information necessary to complete either the live or dead bird and mammal (or other animal) log (Appendix III) is collected before animals enter the care process or dead animals are taken to storage. Detailed protocols for the Processing Unit are maintained internally by OWCN.

Following processing and documentation, all dead animals that have had appropriate evidence collected (photos, feather samples and fur/carapace swabs) should be systematically packaged and stored in locked freezers on site until the conclusion of the event. In certain instances when on-site storage capacity is exceeded, carcasses and samples can be transported (following appropriate Chain of Custody procedures) to a secure freezer for storage, such as those at the Marine Wildlife Veterinary Care and Research Center at Santa Cruz, San Francisco Bay Oiled Wildlife Care & Education Center in Fairfield, or the Los Angeles Oiled Bird Care & Education Center in San

Wildlife Response Plan June 2011

Pedro. This will protect the interests of trustees, RPs, and USCG. If necessary, the carcasses can be re-examined to resolve problems with body counts and species identification, or to secure additional samples for investigations. When federal and state trustee agencies give the authorization, carcasses will be disposed of in accordance with federal and state laws. See Section 4.4.2. for information on necropsies of carcasses.

4.5 Interaction With Other ICS Sections

As noted previously, it is important that the Wildlife Branch Director coordinates with staff in the Planning Section, particularly the Environmental Unit of this section. In addition, coordination is important between the Wildlife Branch and the JIC and with the Natural Resources Damage Assessment (NRDA) group, which is outside the UC structure. For larger spills, it is useful to fill specific roles for both a Wildlife Media Liaison (to assist with media relations at primary care facilities) and an NRDA Wildlife Liaison to coordinate wildlife-specific NRDA issues with the Wildlife Branch.

4.6 Wildlife Branch Director (WBD) Duties

All California Wildlife Branch operations during spill response are directed by the WBD, who supervises the four Groups described above. The WBD's duties include, but are not limited to:

- Arranging for staffing of the Branch
- Developing the Wildlife Branch operations portion of the Site Safety Plan with approval of the Site Safety Officer and ensuring that the Site Safety Plan is implemented by all members of the Branch
- Developing the Branch-specific portions of the Incident Action Plan for each operational period (ICS forms 204 and 215) through coordination with the Planning Section
- Updating the UC, Operations Chief, Environmental Unit and Situation Unit (Planning Section), JIC, and Liaison Officer with information on wildlife at risk and spill related wildlife statistics (e.g., numbers of dead/live oiled birds)
- Establishing internal communications protocols within the Branch
- Determining resource needs in the Branch and arranging for resources through the Logistics Section (ICS form 213)
- Coordinating with the Sampling Specialist in the Planning Section, Environmental Unit regarding oil (from wildlife) samples being collected by Wildlife Branch personnel (if applicable)
- Coordinating with the various land managers and/or trustee agencies (refer to ACP Planning Section, Environmental Sensitivity Indices, Site Summary Sheets for land manager/trustee contact information) regarding Wildlife Branch operations, including potential beach closures to minimize human disturbance to oiled wildlife

- Identifying methods to minimize collateral damage to wildlife and habitat from recovery, transportation, and reconnaissance operations and ensuring that the Branch implements these measures
- Coordinating with Air Operations, if applicable (e.g., for aerial reconnaissance)
- Coordinating decontamination protocols for all personnel in the Branch and proper disposal of any oily waste generated by Branch operations
- Coordinating with the NRDA wildlife liaison
- Ensuring the appropriate use of technology to expedite tasks and to provide greater accuracy of information.

5. WILDLIFE BRANCH STAFFING

Activation of personnel and equipment is based on a number of variables, but primarily on anticipated adverse effects upon wildlife. Number of personnel needed may vary from a WBD and a few additional staff, to hundreds of personnel for a catastrophic spill. For catastrophic spills, Area Commands may be established with multiple parallel structures of the Wildlife Branch. Primary personnel typically come from OSPR or the OWCN, as described below. The largest Groups within the Branch are typically the Recovery & Transportation Group and the Care & Processing Group, each of which may require dozens to hundreds of personnel. In the event of a very large catastrophic spill or a spill affecting an exceptionally sensitive site, many volunteers or additional staff may be needed. In this case, special training sessions would need to be conducted, potentially including one-time abbreviated HAZWOPER Site Safety Training.

OSPR has developed a Wildlife Branch staffing table (Table 1) to be used as a general guide to meet staffing needs for a variety of spills and Wildlife Branch needs. Three levels of Wildlife Branch personnel response are shown in Table 1. Most often the Wildlife Branch Director will initially mobilize personnel at the lowest level (Level I), but each response must be tailored on a case-by-case basis based on an assessment of risk to wildlife in the area. Some circumstances would justify Level II or III (highest) mobilization at the outset. The Wildlife Branch (typically the WBD) will notify the appropriate UC representative (e.g., Planning Section Chief) immediately of changes in the deployment of personnel and equipment as they occur.

Mobilization of equipment is highly dependent on the situation, and the level of activation for equipment must be determined on a case-by-case basis by the WBD in consultation with the UC. In all cases, an OWCN Primary Care Facility (Table 2) would be utilized for animal care. OSPR and OWCN maintain specialized equipment (e.g., boats, vehicles, hazing equipment) that will be deployed as needed.

5.1 Office of Spill Prevention and Response (OSPR)

OSPR staff will usually assume the role of Wildlife Branch Director during a spill response in California. This is a natural consequence of the pivotal position of the Department of Fish and Game, because the Department:

- Is the lead state trustee agency for California's fish and wildlife;
- Has permits and agreements with other Federal agencies to care for special status species and other protected wildlife;
- Has legal mandates to protect wildlife, beyond OPA-90 and OSPRA; and,
- Has the needed expertise, training and experience.

Table 1: Wildlife Branch Staffing Table - Recommended Response of Personnel for Wildlife Branch Operations

This table should be used as a general guide for Wildlife Branch personnel resource needs. Wildlife Branch resources should be tailored specifically to meet the needs of each incident. For incidents involving marine mammals, staffing levels will increase (above levels shown here) to allow for parallel recovery, transport, and processing of mammals and birds. For large catastrophic events (e.g., a Spill of National Significance), Level III staffing will be increased beyond the maximum values shown here.

Staff	Level I (<100 birds)	Level II (100-500 birds)	Level III (>500 birds)
General			
Wildlife Branch Director	1	1	1
Deputy Wildlife Branch Director	0-1	0-1	1
Volunteer Coordinator	0-2	1-2	2-4
GIS Technical Specialist	0-1	1	1
Data Management Coordinator	0	0-1	1
Wildlife Recovery & Transportation			
Recovery & Transportation Group Supervisor	1	1	1
Deputy Recovery & Transportation Group Supervisor	0	0-1	1
Field Recovery Unit Leader	0-1	1	1
Recovery Unit Field Staff	2-20	8-40	12-60
Transportation Unit Leader	0-1	1	1
Transportation Unit Staff	0-4	2-10	6-20
Wildlife Care & Processing	•		
Wildlife Care & Processing Group Supervisor	1*	1	1
Stabilization Unit Leader	0-1	1	1
Stabilization Unit Staff	0-1	2-6	4-12
Wildlife Care Unit Leader	0-1	1	1
Wildlife Care Unit Staff	1-3	6-10	8-15
Wildlife Care Unit Volunteers	0-20	15-40	30-100+
Wildlife Veterinarian	0-1	1	1-2
Veterinary Pathologist	0	0	1
Wildlife Processing Unit Leader	0-1	1	1
Wildlife Processing Unit Staff	0-3	2-6	4-10
Facilities Coordinator	1	1	1
Administrative Coordinator	1	1	1
Administrative Staff	0	0-2	1-2
Wildlife Hazing	•	•	
Wildlife Hazing Group Supervisor	0-1	0-1	0-1
Wildlife Hazing Staff	0-3	0-3	0-5
Wildlife Reconnaissance	•	•	
Wildlife Reconnaissance Group Supervisor	1**	1**	1
Wildlife Hotline Operator	0-1*	1*	1
Aerial Reconnaissance Team	0-3	0-3	0-3
Boat Survey Unit Leader and Staff	0-3	0-3	0-6
Shoreline Survey Unit Leader and Staff	0-6	1-10	4-20

* May be same as Recovery & Transportation Group Supervisor

** May be same as Wildlife Branch Director or Recovery & Transportation Group Supervisor

Typically, the OSPR Field Response Team responding biologist will assume the role of WBD upon arrival at the scene. Depending on the severity of the spill and staffing needs, this person may be replaced by other OSPR staff with specialized wildlife response training.

OSPR staff may also fill various other roles within the Branch, such as Deputy WBD, GIS specialist, and various Reconnaissance and Recovery & Transportation roles.

5.2 Oiled Wildlife Care Network (OWCN)

The OWCN, a statewide cooperative system of specialized wildlife health centers and organizations set up by statute (Government Code § 8670.37.5), is integral to Wildlife Branch operations. The OWCN is administered by the Wildlife Health Center (WHC) at UC Davis. The WHC has a Memorandum of Understanding with OSPR related to the OWCN for the establishment and equipping of wildlife rescue and rehabilitation stations, and providing services for the rescue and rehabilitation of oiled wildlife. Specifically, this Memorandum states that "in the event of any oil spill that impacts or threatens to impact the marine waters of the state, the WHC will provide to the Administrator, upon request, the OWCN Director and administration and coordination of all available trained OWCN personnel to provide services for the rescue, medical treatment, and rehabilitation of oiled marine wildlife."

OWCN maintains a corps of veterinarians, paid staff, and professionally-trained volunteers. OWCN has currently enlisted more than 30 academic, private non-profit, and rehabilitation organizations (OWCN Member Organizations) to actively participate during oil spill responses, and includes 12 permanent wildlife care facilities along the California coast (see Figure 3 and Table 2) for use during a spill. During a spill, if a particular wildlife care facility becomes overwhelmed, additional facilities can be utilized. For more information on the OWCN, see the OWCN website at www.owcn.org.

The Recovery & Transportation, Care & Processing, and Hazing Groups are typically staffed and managed by the OWCN. Through regular training programs, the OWCN maintains a corps of pre-trained volunteers with training in wildlife capture techniques as well as HAZWOPER certification.

Organization	County	Activation	Designed Oiled Animal Capacity
Northcoast Marine Mammal Center, Crescent City	Del Norte	Nov. 1995	15 marine mammals
Humboldt State University, Arcata	Humboldt	Jan. 1997	400 birds
The Marine Mammal Center, Sausalito	Marin	Dec. 1995	40 marine mammals 10 sea otters
San Francisco Bay Oiled Wildlife Care and Education Center (OSPR/IBRRC), Cordelia	Solano	May 2000	1000 birds

Table 2: OWCN Primary Care Facilities

Wildlife Response Plan June 2011

UC Santa Cruz, Santa Cruz	Santa Cruz	Aug. 2000	400 birds
Marine Wildlife Veterinary Care Research Center (OSPR), Santa Cruz	Santa Cruz	July 1997	125 sea otters, 50 birds, 10 other marine mammals
Pacific Wildlife Care, Morro Bay	San Luis Obispo	Apr. 2000	200 birds
Los Angeles Oiled Bird Care and Education Center (OSPR/IBRRC), San Pedro	Los Angeles	Sept. 1999	1000 birds
Marine Mammal Care Center at Fort MacArthur, San Pedro	Los Angeles	Nov. 1995	20 marine mammals
Wetlands and Wildlife Care Center of Orange County, Huntington Beach	Orange	Mar. 1997	400 birds
Sea World San Diego, San Diego	San Diego	Dec. 1996	20 marine mammals including sea otters; 400 birds; sea turtles as needed

Figure 3: Map of Oiled Wildlife Care Facilities and Member Organizations (as of March 2011)



OILED WILDLIFE CARE NETWORK

5.3. Volunteers

Wildlife Branch personnel may include "pre-trained" volunteers, "convergent" volunteers, or both, whose training may range from none to highly skilled. Most "pre-trained" volunteers used in animal care activities are provided by OWCN Member Organizations and managed by the OWCN Volunteer Coordinator. Management of convergent (previously un-trained) volunteers that may be utilized for tasks both related and unrelated to wildlife capture and rehabilitation is coordinated by the OSPR Statewide Volunteer Coordinator. During a spill, the WBD, in coordination with the Wildlife Care & Processing Group and Recovery & Transportation Group Supervisors, will determine the need for volunteer assistance and coordinate with the OWCN and OSPR Volunteer Coordinators.

The Coordinators will establish volunteer outreach mechanisms (e.g., toll free numbers, public information announcements, press releases) and manage the influx of convergent and pre-trained volunteers. If there is a need for an Emergency Volunteer Center, the State and the OWCN Volunteer Coordinator may work directly with an OWCN Member Organization volunteer coordinator for additional staffing, facility use and call-out. The Member Organization's volunteer coordinator must be trained by both the State Volunteer Coordinator and the OWCN Volunteer Coordinators on the protocols for volunteer activation during an oil spill response. Convergent volunteers who wish to assist with oiled wildlife will be jointly screened by the OWCN and OSPR Volunteer Coordinators. Volunteers must have proper health and safety training per the Site Safety Plan. Volunteers working under the auspices of the DFG must also meet all safety requirements of the DFG and OWCN.

5.4 Wildlife Experts/Contractors

There are a number of experts and contractors that can assist with Wildlife Branch operations (e.g., for wildlife reconnaissance). OSPR maintains this list of experts in a separate document titled "List of Experts and Contractors for Wildlife Operations", which is updated on a regular basis. Included in this category are staff of other resource agencies, including the USFWS, National Park Service, NOAA, California State Parks, and other regional agencies.

5.5 Potential Responsible Party

A potential responsible party (contingency plan holder) can (and typically does) name the OWCN in its contingency plan(s) as its identified wildlife response organization. The responsible party may include other wildlife care staff in Wildlife Branch positions through the UC. All personnel and equipment supplied by the responsible party to the Wildlife Branch will be managed by the WBD under the UC.

5.6 Personnel Safety

Worker safety must be considered before any wildlife reconnaissance, protection or retrieval effort is conducted. Safety hazards that may confront Wildlife Branch personnel include, but are not limited to, toxic vapors, fire hazard, hazardous weather and seas, unsafe footing, diseases or injuries inflicted by wild animals, and fatigue. Therefore, all Wildlife Branch activities must conform to the Site Safety Plan for the response, and all personnel involved in Wildlife Branch operations must have appropriate job-specific safety training for the tasks to be performed. They must be adequately protected with the appropriate personal protective equipment (PPE). To minimize dangers associated with fatigue, Group Supervisors should establish appropriate staffing rotations.

Personnel conducting wildlife care at the rehabilitation and/or stabilization facility and/or wildlife transportation must typically have Hazard Communication (HAZCOM) training. Personnel conducting wildlife recovery/capture activities must have, at a minimum, current 24-hour HAZWOPER training, unless otherwise approved by the Site Safety Officer (e.g., if they will not be entering a "hot zone").

Those people involved with animal handling should be trained in techniques that ensure worker safety and present the least amount of stress to wildlife. All personnel involved in wildlife capture are required to have taken the OWCN Recovery & Transportation training (unless otherwise approved by the OWCN or WBD), which includes information on topics such as proper PPE, how to handle wildlife, and protocols related to zoonotic diseases.

A spill-specific Site Safety Plan can be modified to address specific wildlife operational needs. A sample wildlife-specific Site Safety Plan is provided in Appendix II; the wildlife portion of the Site Safety Plan is typically prepared by the WBD and submitted to the Site Safety Officer for approval and incorporation into the Site Safety Plan. Wildlife Branch personnel are required to read and sign the Site Safety Plan prior to commencing activities. In the event a Site Safety Plan has not yet been prepared, the Initial Site Safety Plan should be read and signed. In addition, a task-specific "Tailgate" Safety Meeting should be conducted by the Supervisors/Leaders each day prior to daily activities.

5.7 Interaction with Local Agencies

Local government agencies and local NGOs can potentially help staff the Wildlife Branch and provide logistical support. Interactions with local agencies and other groups is typically conducted through the Liaison Unit. Local agencies can provide local expertise on sensitive sites (and are typically integrated into the Environmental Unit of the Planning Section for this purpose), can assist with staffing the Wildlife Reporting Hotline, can assist with beach closures to reduce disturbance to wildlife, and can provide staging and/or stabilization sites for wildlife Recovery & Transportation. Although they typically do not have HAZWOPER certification, local animal control agencies can potentially provide logistical support.

6. PREVENTING AND REDUCING IMPACTS TO WILDLIFE AND OTHER RESOURCES DURING SPILL RESPONSE

6.1 Considerations for Implementing Response Countermeasures (Offshore and Shoreline Oil Recovery and ARTs)

The primary objective of the Wildlife Branch is to minimize wildlife impacts, which includes helping to prevent injury to wildlife or habitats from both the oil and from the implementation of response countermeasures, as well as providing the best achievable care to impacted wildlife. Response countermeasures include mechanical offshore recovery methods, applied response technologies (ARTs, such as dispersants), and shoreline recovery techniques. The application of these countermeasures, whether for wildlife protection or for other aspects of spill response, should be guided by the sensitivity and vulnerability of wildlife and habitats in the spill response area. Similarly, staging areas and site access for equipment and response personnel should be selected carefully to avoid collateral impacts.

The simplest means of protecting marine wildlife from an oil spill is to prevent oil from reaching areas where wildlife are concentrated, through coordination by the Planning Section with the Operations Section. In many cases, this can be accomplished by tailoring the use of standard spill response equipment and techniques to increase protection of wildlife. The Planning Section, with input from the Wildlife Branch when possible, will evaluate spill response countermeasures for their potential to cause collateral harm to wildlife, and propose the alternative that is least harmful to wildlife and habitats.

The Resources at Risk Specialist in the Planning Section's Environmental Unit, in close coordination with local experts and the WBD, should identify known wildlife concerns (e.g., areas containing threatened and endangered species) and use available wildlife reconnaissance data (e.g., identification of large flocks of pelagic birds) to help the Planning Section evaluate environmental tradeoffs from different response strategies. This must be accomplished quickly but must also be consistent with the overall response needs.

Anytime ARTs (e.g., dispersants or *in-situ* burning) are considered, special attention should be paid to their potential effects on wildlife, their method of application, and monitoring during application. Dispersants should be applied in such a way as to avoid, to the maximum extent practicable, spraying seabirds outside the oil slick being treated, and should not be applied directly to marine mammals or sea turtles within or outside of an oil slick. There is a separate California Dispersant Use Plan that details conditions and constraints for dispersant use, including separate wildlife reconnaissance. If *in-situ* burning is considered, the plan should include wildlife hazing within the burn area and capturing wildlife at sea if animals are already oiled. During a spill response, approval to use dispersants or *in-situ* burning would be evaluated and approved of by the Regional Response Team and UC on a case-by-case basis. Wildlife reconnaissance ("wildlife spotters") and wildlife hazing associated with ARTs would be coordinated by

the Environmental Unit of the Planning Section, with assistance from the Wildlife Branch.

6.2 Reducing Disturbance-Related Impacts to Wildlife and Other Resources During Spill Response

In order to recover as many spill-affected animals as possible, the WBD should identify actions to reduce human-related disturbances of wildlife along oiled beaches, shorelines, and known stranding areas. Live oiled or injured wildlife typically will not strand on a shoreline that has constant intensive human activity. This causes the wildlife to stay at sea or search for more isolated locations. A delay in stranding can cause a delay in capture and subsequent rehabilitation that, in turn, can decrease chances of survival. Thus, when feasible, it is advisable for the UC to work with trustees or local jurisdictions to close such areas to the public (especially to off-leash dogs), and allow access only to response personnel. OSPR wardens, local law enforcement, and/or convergent volunteers can potentially be used to help direct the general public away from impacted areas.

It is also important that response activities do not adversely affect wildlife (particularly special-status species) or sensitive habitats. To minimize collateral damage, the WBD (in coordination with Environmental Unit of the Planning Section) must identify locations where response actions may disturb wildlife. Personnel involved in response activities should be alerted to the presence of nesting birds, pinniped pupping and haul-out areas, listed critical habitat, and other sensitive habitats. Sensitive habitats should be posted and access should be restricted. The WBD and the Resources at Risk Specialist in the Planning Section's Environmental Unit should consult and work in conjunction with other trustee agencies and land managers (e.g. the NPS, DPR, National Marine Sanctuaries, and National Wildlife Refuge System) in order to reduce or eliminate collateral damages to natural resources during response efforts. To avoid adverse impacts to cultural resources, the WBD should coordinate with the Historic Property Specialist (see RCP Section 1002.02.03 or: http://www.achp.gov/NCP-PA.html). This coordination typically occurs through the Planning Section.

Special protocols have been developed for response within potential habitat for Clapper Rails, Snowy Plovers, and Least Terns (see Appendix II). At the Farallon Islands National Wildlife Refuge, special protocols have been developed that greatly limit spill response activities to minimize impacts to sensitive wildlife resources (Appendix IId). Similarly, at Channel Islands National Park, biosecurity protocols have been established to minimize the possibility of introduction of non-native species (Appendix IIe), and wildlife Recovery & Transportation activities should occur only after consultation with National Park natural resource personnel (see the Los Angeles/Long Beach ACP Section 9814 for more information). For other particularly sensitive sites, such as islands used by nesting birds (e.g., Año Nuevo Island, San Clemente Island, or Castle Rock NWR), special protocols should be developed through consultation with appropriate trustees early in the response. The public and response personnel outside of the Wildlife Branch should be instructed not to attempt to capture, disturb, or dispose of oiled wildlife, but to contact the Oiled Wildlife Reporting Hotline to report the stranding. The public should also be alerted (via the Joint Information Center) to leave both live stranded animals and dead animals in place and undisturbed so that they may be retrieved by trained response personnel. It is particularly important to keep dogs away from incapacitated wildlife. The locations of stranded animals can be flagged by cleanup personnel to alert wildlife recovery teams and aid in expedited recovery.

6.3 Wildlife Hazing

Wildlife hazing (see Section 4.2) involves actions to keep wildlife away from oil and cleanup operations. If warranted, hazing activities are implemented to prevent animals from establishing or continuing regular use patterns within a contaminated area. If adverse effects on wildlife are deemed to be unavoidable given the predicted movement of oil in the hours and days following a discharge, then hazing can be used with little risk of worsening those adverse effects. Hazing should always be considered in heavily oiled habitats, particularly when clean sites are present in the vicinity. Hazing is likely to be most effective if discrete areas such as coastal lagoons, estuaries and bays have been oiled and wildlife can be kept out of these areas. Hazing is likely to be ineffective or counterproductive if the spill area is too large to focus deterrent actions or if animals are likely to be pushed into oiled habitat. Wildlife that has already been oiled should not be dispersed, because this can lead to the introduction of oiled animals into uncontaminated areas and populations. Rather, oiled animals should be captured as soon as practical.

Once oiled, habitats that have been traditionally attractive to wildlife may be candidates for hazing actions since wildlife often continue to use their traditional sites even when an area is oiled. If oil-free and disturbance-free habitats are known to be available in the vicinity and traditional use areas are oiled, hazing may protect wildlife. In addition to the benefits to living natural resources, there is also a strong economic incentive for hazing, in terms of savings associated with the cost of cleaning oiled birds (and subsequent compensatory restoration).

Hazing devices include both visual and auditory techniques. A variety of hazing devices are available and can be deployed to meet the situation, including aircraft, propane cannons, pyrotechnics, airboats, ATVs, sonic buoys, mylar tape, lasers, flags, distress and alarm calls, and effigies. Specialized hazing equipment, hazing techniques, and special hazing considerations for birds are described in detail in the *Bird Hazing Manual: Techniques and Strategies for Dispersing Birds from Spill Sites,* published by OSPR and U.C. Davis (available online at: http://anrcatalog.ucdavis.edu/pdf/21638.pdf). Specialized equipment is maintained by OSPR and OWCN. Underwater sonic deterrence may be effective at hazing cetaceans (see the Northwest Wildlife Response Plan in the Northwest ACP [RRT Region X] at:

http://www.rrt10nwac.com/Files/NWACP/Chapter_9970.pdf). Exclusion of animals,

including anadromous fish (e.g., with block nets or other physical impediments) out of an impacted area may also be an effective means of minimizing impacts.

Hazing activities must take place only under the authority and oversight of trustee agencies, in coordination with the UC. As noted earlier, a FESA Section 7 consultation (or verbal approval) with the USFWS or NFMS will be required to haze federally-listed wildlife species. The recommendation to haze will be guided by site-specific and species-specific factors present at the time of the spill, and availability of proven hazing techniques.

6.4 Pre-emptive Capture of Wildlife

In rare cases, pre-emptive capture of wildlife at risk of oiling should be considered. The primary factor limiting the efficacy of this technique is the question of what to do with the animals once they are captured. The sea otter contingency plan (Appendix II), for example, allows for this technique, and facilities exist (including mobile floating pens) in which otters can be housed for the duration of a spill event. However, OWCN facilities may become filled with oiled birds and mammals during larger spills; thus before pre-emptive capture is considered, a site for relatively long-term care in captivity should be identified (animals captured and released elsewhere could return to the site of the spill). Pre-emptive capture may be prioritized for certain special-status species for which loss of even a few individuals could have population-level consequences, or for birds that are flightless during wing-feather molt (e.g., alcids during late summer/fall). For special-status species, pre-emptive capture may include the collection of eggs or chicks for captive rearing (see Appendix II). Pre-emptive capture of marine or anadromous fishes, sea turtles, or abalone would be conducted in coordination with NMFS.

Pre-emptive capture would be conducted by a special unit of the Wildlife Recovery & Transportation Group. Pre-emptive capture would require prior approval from the UC and relevant Trustee agencies, and could require special permits.

6.5 Wildlife Capture Guidelines; Preventing Negative Impacts

The Recovery & Transportation Group Supervisor will provide Recovery & Transportation teams with information on which birds should be captured; an effort should be made to avoid capturing birds that are not impacted by the spill. For example, sea ducks roosting on the shoreline may seem abnormal, but if no oil is observed and the birds are otherwise acting normally, they should not necessarily be captured during spill response.

7. ACTIVATION AND DEMOBILIZATION OF WILDLIFE BRANCH OPERATIONS

7.1 Activation of OSPR Wildlife Operations Resources

OSPR's early Wildlife Branch operations will be guided by the ACP and this Plan, and then will be integrated with the UC as it is formed. Because OSPR has the mandate and the capacity, the UC may anticipate that OSPR will mobilize its wildlife response resources and begin operations (starting with Reconnaissance) immediately upon notification of a significant spill. When taking early actions, OSPR will maintain close coordination with the evolving UC and in particular with the Situation Unit Leader. Such early but prudent initiation of a wildlife response will ensure timely mobilization of dedicated resources, will minimize adverse effects upon wildlife, and will contribute to effective cost containment.

Initially, essential roles (Table 1) will be filled by on-scene personnel. As response actions become more involved, OSPR and OWCN staff will be brought in from other locations to help fill Wildlife Branch roles. OSPR maintains a list of available personnel that have been trained for various ICS positions in spill response. As soon as feasible, but in any event after the first 24 hours of a spill, the acting WBD will direct the development of the Wildlife Branch operations element of the Incident Action Plan, will submit it for review and approval by the UC, and will begin coordinating with the other trustee agencies for staffing needs, as warranted.

7.2 Activation of OWCN Wildlife Branch Operations Resources

The OWCN responds in conjunction with OSPR with respect to Wildlife Branch operations and, if needed, activation can be virtually simultaneous. OWCN may be activated by OSPR's On-Duty Officer (ODO), by the State On-Scene Coordinator, by the WBD or by the Responsible Party (if OWCN is listed in RP's contingency plan). Through the OWCN, dedicated wildlife operations equipment and specially-trained response personnel can be deployed immediately in combinations dictated by spillspecific circumstances (see Table 1). In consultation with the UC and the WBD, the OWCN Director (or his or her designee) may begin early notification actions of OWCN response personnel and facilities, placing them on stand-by, and enabling them to prepare their facilities. Activation of field response teams occurs after sufficient details on the spill are available to allow OWCN to determine what resources to deploy and where.

OSPR and OWCN can be contacted directly regarding spill notification and Wildlife Branch response at any one of the following telephone numbers:

OWCN Response Hotline:	(877) 823-6926			
	(877) UCD-OWCN			
DFG OSPR/California Department of. Parks and Recreation Dispatch				
(NORCOM):	(916) 358-1300			
CalEMA Oil Spill Hotline:	(800) OILS-911			

7.3 Criteria for Activating Wildlife Branch Operations

When there is a reported spill, the decision of whether to activate Wildlife Branch operations generally will be based on the expertise of the responding OSPR biologist. In short, any time that wildlife impacts (even one animal) are expected from a reported spill, Wildlife Branch operations should be activated. However, the following conditions should be taken into consideration regarding activating Wildlife Branch operations:

- Product type (e.g., refined products are more acutely toxic);
- Extent of release, size of area impacted;
- Presence of Listed Species;
- Numbers and types of animals in the area;
- Habitat type (e.g., wetland);
- Seasonality (breeding season, migration period); and/or
- Weather and sea state.

OSPR/OWCN will sometimes get notified directly about oiled wildlife in the absence of a reported spill. OSPR maintains internal guidelines for response to "mystery events" but, for the most part, notification activities listed below should be followed. The decision whether to activate will then be made by the appropriate OSPR representative (e.g., WBD or other OSPR Scientific staff, in consultation with OWCN). In such events, if the source of the oiling is unknown, samples of oiled feathers/fur will typically be sent to the OSPR Petroleum Chemistry Lab for immediate testing (see internal OSPR guidelines for response to mystery events). Internal guidelines for mystery events match the guidelines below in terms of thresholds for activation.

There are two levels of initial response to oiled wildlife events: notification and activation. Notification involves notifying the OWCN of the potential for activation, but does not involve any actual mobilization of resources, and no costs are incurred. Early notification of OWCN is always important to allow prompt mobilization if activation is required. Prior to activation, the OWCN may put staff and/or an OWCN facility on stand-by. Activation involves actual mobilization of resources (and the incurring of appropriate costs) for wildlife response, and may include initial mobilization of Recovery & Transportation teams, Reconnaissance and Hazing groups, and subsequent Care & Processing personnel and facilities.

7.3.1 OWCN Notification

If there is a declared spill (i.e., reported to CalEMA) with potential risk to wildlife, the OSPR on-call staff (the responding biologist or ODO) should contact OWCN (877-823-6926) for notification.

If there is no report of a spill but oiled wildlife are reported, OWCN should be contacted (877-823-6926) and the OWCN should contact NORCOM to notify the OSPR on-call staff <u>if and when</u>:

- At least 3 live or dead oiled animals are reported from the same general location in a single day,
- There are reports from 3 consecutive days of 1 or more oiled animal per day from the same general location, or
- There is at least 1 live or dead oiled sea otter reported.

The on-call OSPR warden and biologist, in consultation with the OWCN, will determine if there is a need to activate Wildlife Branch operations and whether to notify CalEMA. These actions will occur on a case-by-case basis. The on-call biologist assumes the role of WBD immediately (i.e., even in the absence of a UC), but may be replaced by a more experienced WBD as the situation develops further. The OSPR Wildlife Response Specialist should also be notified if the criteria above are met.

7.3.2 OWCN Activation

If there is a declared spill (i.e., reported to CalEMA) with observed or imminent impacts to wildlife, the OSPR responding biologist should contact OWCN (877-823-6926) for activation. Activation of OWCN should occur after sufficient information about the spill is known to allow for appropriate initial staffing levels and equipment resources to be determined.

If there is no reported spill but oiled wildlife are reported, the OWCN and OSPR should mobilize resources and activate Wildlife Branch operations (and CalEMA should be contacted to notify other response agencies and a CalEMA Hazardous Materials Spill Notification Report should be filed) in most cases <u>if and when</u>:

- At least 5 live or dead oiled animals have been confirmed in a single day from the same general location;
- There are confirmed reports from 3 consecutive days of at least 2 live or dead oiled animals per day from the same general location,;
- There is 1 or more live oiled pinniped or cetacean in obvious distress; and/or
- There is 1 or more oiled sea otter(s) (live or dead) observed.

Samples of oiled feathers or fur should be sent to the OSPR Petroleum Chemistry Lab immediately for testing to determine if the source is likely anthropogenic as opposed to natural petroleum seepage.

These guidelines allow for some flexibility, and the ultimate decision to activate Wildlife Branch operations should be based on group discussions with OSPR (including the Wildlife Response Specialist) and the OWCN.

7.4 Criteria for Deactivating/Demobilizing Wildlife Branch Operations

The WBD, in consultation with the Planning Chief, the Recovery & Transportation Group Supervisor, and other trustee agencies, will determine at what point to deactivate wildlife Recovery & Transportation for a given operational division, and overall. Typically, Recovery & Transportation will continue until field effort results in no additional captures for one or more days.

The WBD may extend Recovery & Transportation within a division or geographic area if warranted by a change in weather or sea state conditions (e.g., on-shore winds, extreme tidal fluctuations, or both) that could likely bring more oiled wildlife ashore. Wildlife Branch operations will continue while there is any Recovery & Transportation activity, or any animals are still in care. Wildlife Branch operations will be deactivated when no animals remain in care.

Upon conclusion of Wildlife Branch operations, its activities are demobilized, following standard checkout procedures identified through the ICS and coordinated with the UC (note: demobilization of other non-wildlife response activities is addressed in the ACP). Wildlife Branch operations demobilization occurs only after a conclusive determination by the WBD, in consultation with the Wildlife Care & Processing Group Supervisor, other Wildlife Branch Group Supervisors, and other trustee agencies and land managers, that recovery and care activities are no longer needed for wildlife affected by the spill. Demobilization of Wildlife Branch groups and units will generally lag behind that of response equipment and personnel, for several reasons, such as animals remaining in rehabilitative care, the presence of residual oil, and the presence of visibly oiled animals. This lag time may last several weeks.

One of the last resources of the UC to be demobilized will often be OWCN personnel, equipment and facilities used during the spill. Because cleaning, treatment and rehabilitation of oiled wildlife may last several weeks, animals brought the rehabilitation center late in the response may require care after most other response resources have demobilized. In general, the rehabilitation center will continue to operate for three weeks following admission of the last animal into rehabilitation. During that time, as more animals are released and fewer animals remain in care, personnel and equipment resources will be gradually demobilized. Before closing, after the last animal leaves care, the center will be sanitized, decontaminated, restocked and prepared for the next response.

APPENDICES TO THE WILDLIFE RESPONSE PLAN FOR OIL SPILLS IN CALIFORNIA

Appendix I: RESOURCES

- a. Key Phone Numbers
- b. List of Internal OSPR Resources
- c. List of Internet Resources
- d. List of Threatened and Endangered Coastal Species (animals only)

Appendix II. SPECIAL PROTOCOLS & PLANS

- a. Guidelines for Spill Response involving Snowy Plovers
- b. Guidelines for Spill Response involving Least Terns
- c. Guidelines for Spill Response involving Clapper Rails
- d. Protocol for Wildlife Response at the Farallon Islands NWR.
- e. Biosecurity Requirements for the Channel Islands National Park
- f. Sea Otter Oil Spill Contingency Plan
- g. Wildlife-Specific Safety Plan

Appendix III. FORMS

- a. Beach Search Effort Log
- b. Shoreline Wildlife Reconnaissance Survey Form
- c. Wildlife Branch Daily Report Form
- d. Processing Unit Forms
- e. Volunteer Forms

Wildlife Response Plan June 2011

APPENDIX I

RESOURCES

- a. Key Phone Numbers b. List of Internal OSPR Resources
- c. List of Internet Resources
- d. List of Threatened and Endangered Coastal Species (animals only)

APPENDIX Ia

KEY PHONE NUMBERS

General Response

DFG OSPR/CA Dept. Parks and Rec. Dispatch (NORCOM): (916) 358-1300 **USCG-National Response Center:** (800) 424-8802 USCG-Marine Safety Office (MSO) San Francisco Port Area: (415) 399-3545/3547 USCG-MSO Los Angeles/Long Beach Port Area: (562) 980-4444 USCG-MSO San Diego Port Area: (619) 557-5860 (day) (619) 557-5870 (eve) CalEMA Oil Spill Hotline (800) OILS-911

OWCN

OWCN Activation/Oiled Animal Hotline

OWCN Volunteer Hotline

(877)-823-6926 [(877)-UCD-OWCN] (800) 228-4544

USFWS

Primary contacts listed below; for complete listing see the "USFWS Oil and Hazardous Materials Spill Response Contacts" elsewhere in the RCP and in the OSPR internal resources.

Regional Response Coordinator - Damian Higgins	(916) 414-6548 (office)
	(916) 943-8529 (mobile)
Arcata Fish & Wildlife Office - Randy Brown	(707) 822-7201 (office)
(Del Norte, Humboldt, Mendocino, Siskiyou, Trinity Counties)	(707) 834-4529 (mobile)
Klamath Falls Fish & Wildlife Office – Ron Larson	(541) 885-2506 (office)
(Modoc and Siskiyou Counties)	(541) 891-3042 (mobile)
Sacramento Fish & Wildlife Office – John Henderson	(916) 414-6595 (office)
(Central Valley, Sierra Nevada, S.F. Bay south to Santa Cruz)	(916) 799-0588 (mobile)
Ventura Fish & Wildlife Office – Denise Steurer	(805) 644-1766 x339 (office)
(Monterey County south to Los Angeles County)	(805) 798-4755 (mobile)
Carlsbad Fish & Wildlife Office – Judy Gibson	(760) 431-9440 x260 (office)
(Los Angeles south to San Diego County)	(760) 271-6934 (mobile)
NOAA-NMFS	

California Marine Mammal Stranding Network	(301) 755-4981 (mobile)
Coordinator – Sarah Wilkin	

APPENDIX Ib

LIST OF INTERNAL OSPR RESOURCES

The following resources are not included in these appendices to the Wildlife Response Plan, but can be found on the OSPR internal server as the OSPR Wildlife Operations Resources for reference. These documents are generally updated more frequently than the Wildlife Response Plan, and have details that are not necessary to include here.

1. Job Aids

- 1.1. Guidelines for Wildlife-related Public Relations
- 1.2 List of Literature Related to Wildlife Operations
- 1.3. List of Resources-at-Risk (RAR) Sources of Information
- 1.4 Tips and Considerations for the Wildlife Branch Director
- 1.5 Sample Wildlife Operations Plan
- 1.6 Sample Completed ICS Form 204
- 1.7 Staff Availability Forms

2. OWCN Guidelines

- 2.1. OWCN Recovery & Transportation Guidelines
- 2.2 OWCN Wildlife Capture Techniques
- 2.3 OWCN Protocols for Care of Oil-affected Birds
- 2.4 OWCN Protocols for Care of Oil-affected Marine Mammals
- 2.5 OWCN Response Personnel Compensation and Travel Reimbursement Policy

3. Wildlife Processing Unit Protocols

- 4. OSPR Guidelines
 - 4.1. OSPR Guidelines for Wildlife Response During "Mystery Spill" Events in California
 - 4.2 OSPR Guidelines for Aerial Survey of Wildlife
 - 4.3 OSPR Guidelines for Oil Sample Collection and Shipment
- **5.** Contact Information
 - 5.1 OSPR List of Experts and Contractors for Wildlife Operations
 - 5.2 USFWS Oil and Hazardous Materials Spill Response Contacts (complete listing)
 - 5.3 List of OSPR and OWCN Wildlife-Specific Equipment
- 6. MOUs
 - 6.1. Federal Interagency MOU
 - 6.2. USFWS Cooperative Agreement and MOU
 - 6.3. NMFS MOA
 - 6.4. BLM MOU regarding National Monuments
 - 6.5. OWCN MOU between OSPR and University of California

APPENDIX Ic

INTERNET RESOURCES

General:

Wildlife Response Plan for California (and other misc. items): http://www.dfg.ca.gov/ospr/wild-response.aspxl

Area Contingency Plans (see sections 9800): http://www.dfg.ca.gov/ospr/

Bird Hazing Manual; Techniques and Strategies for Dispersing Birds from Spill Sites (by W. Paul Goreznel and Terrell P. Salmon) is available as a PDF document at: <u>http://anrcatalog.ucdavis.edu/pdf/21638.pdf</u>

Oiled Wildlife Care Network:

http://www.owcn.org

California Avian Data Center Spill Response Forms:

http://data.prbo.org/cadc2/index.php?page=oil-spill-response-tools

Resources at Risk:

Environmental Sensitivity Index maps:

http://response.restoration.noaa.gov/

[under "pollutants in the marine environment" go to "assessing risk to ecological resources", work you way through to downloading PDF maps...]

Southern California Brown Pelican Roost Site Atlas:

http://www.darrp.noaa.gov/southwest/amtrader/brown.html

Biogeographic Assessment off North/Central California (for National Marine Sanctuaries):

http://ccma.nos.noaa.gov/products/biogeography/canms_cd/welcome.html [look at analyses/maps]

Biogeographic Assessment of the Channel Islands National Marine Sanctuary: http://ccma.nos.noaa.gov/products/biogeography/cinms/

Western Snowy Plover recovery Units (approximate overview of nesting sites): <u>http://www.westernsnowyplover.org/plover_map/map.php</u> [click on recovery unit for individual beaches]

APPENDIX Id

List of Threatened and Endangered Coastal Species Occurring in California (animals

only, as of March 2011). For updated information, see http://www.dfg.ca.gov/wildlife/nongame/.

Scientific Name	English Name	Federal Endangered Species Act	California Endangered Species Act	Habitat	Range
Birds					
Gavia adamsii	Yellow-billed Loon	Candidate		Ocean/bays	South to Monterey (winter)
Phoebastria albatrus	Short-tailed Albatross	EN		Ocean	Throughout Pacific
Pelecanus occidentalis californicus	California Brown Pelican	Delisted	Delisted	Ocean/bays	Throughout Pacific
Sternula antillarumn browni	California Least Tern	EN	EN	Ocean/bays	North to SF Bay (summer)
Brachyramphus marmoratus	Marbled Murrelet	ТН	EN	Ocean	South to Morro Bay
Synthliboramphus hypoleucus	Xantus's Murrelet	Candidate	ТН	Ocean	Throughout CA
Rallus longirostris obseletus	California Clapper Rail	EN	EN	Salt marsh	SF Bay
Rallus longirostris flavipes	Light-footed Clapper Rail	EN	EN	Salt marsh	Southern CA coast
Laterallus jamaicensis coturniculus	California Black Rail		ТН	Salt marsh	SF Bay
Charadrius alexandrinus nivosus	Western Snowy Plover (Pacific Coast)	ТН		Beaches/wetlands	Throughout CA
Calidris canutus	Red Knot	Candidate		Beaches/wetlands	Throughout CA
Haliaetus leucocephalus	Bald Eagle	Delisted	EN	Bays (rare)	Throughout CA
Gymnogyps californianus	California Condor	EN	EN	Various	Big Sur area (on coast)
Passerculus sandwichensis beldingi	Belding's Savannah Sparrow		EN	Salt marsh	Southern CA coast
Mammals	•				
Reithrodontomys raviventris	Salt-marsh harvest mouse	EN	EN	Salt marsh	SF Bay
Enhydra lutris nereis	Southern sea otter	TH		Ocean	SF Bay to Southern CA
Arctocephalus townsendi	Guadalupe fur seal	ТН	ТН	Ocean/islands	Very rare on Channel Islands
Eumatopias jubatus	Steller sea lion (eastern)	тн		Ocean/islands	South to central CA
Balaenoptera musculus	Blue whale	EN		Ocean	Throughout Pacific
Balaenoptera physalus	Fin whale	EN		Ocean	Throughout Pacific
Megaptera novaengliae	Humpback whale	EN		Ocean	Throughout Pacific
Orcinus orca	Killer whale (Southern res. DPS)	EN		Ocean	South to Monterey Bay
Physeter glacialis	Sperm whale	EN		Ocean	Throughout Pacific

Scientific Name	English Name	Federal Endangered Species Act	California Endangered Species Act	Habitat	Range
Fish		Species Act	Species Act	Παμιταί	Kange
FISH					Sacramento
	Green sturgeon				River/ delta/ San
Acipenser medirostris	(southern DPS)	TH		Rivers/ocean	Francisco Bay
	Steelhead (various				South to LA
Oncorhynchus mykiss	DPS)	TH/EN		Rivers/streams	County
	Coho salmon (various				South to central
Oncorhynchus kisutch	DPS)	TH/EN	TH/EN	Rivers/streams	CA
Oncorhynchus	Chinnok salmon				
tshawytscha	(various DPS)	TH/EN	TH/EN	Rivers/ocean	South to SF Bay San Francisco
Hypomesus transpacificus	Delta smelt	тн	EN	Brackish delta	San Francisco Bay Delta
transpacificus	Longfin smelt (SF Bay			DIACKISII UEILA	San Francisco
Spirinchus thaleichthys	Delta pop.)	Candidate	тн	Brackish delta	Bay Delta
	Pacific eulachon	Curraidate		Draokion doka	South to northern
Thaleicthys pacificus	(southern DPS)	ТН		Rivers/ocean	CA
				Coastal	
Eucyclogobisu newberryi	Tidewater goby	EN		lagoons	Throughout CA
Invertebrates				-	
Haliotus cracherodii	Black abalone	EN		Rocky subtidal	Throughout CA
				Í	North to Pt.
Haliotus sorenseni	White abalone	EN		Rocky subtidal	Conception
	California freshwater				North SF Bay
Syncaris pacifica	shrimp	EN	EN	Streams	area
Amphibians					
				Ponds/	
				streams/	
	California red-legged			coastal	North to Sonoma
Rana aurora draytonii	frog	TH		lagoons	County
Reptiles (sea turtles)					Dana in a th
Chelonia mydas	Green sea turtle	тн		Ocean	Rare in southern CA
Dermochelys coriacea	Leatherback sea turtle	EN		Ocean	Throughout CA
					Rare throughout
Caretta caretta	Loggerhead sea turtle	ТН		Ocean	CA
					Rare in southern
Lepidochelys olivacea	Olive Ridley sea turtle	EN		Ocean	CA

* Codes:

EN = Endangered TH = Threatened

PD = Proposed for delisting

APPENDIX II

SPECIAL PROTOCOLS AND PLANS

- a. Guidelines for Spill Response involving Snowy Plovers
- b. Guidelines for Spill Response involving Least Terns
- c. Guidelines for Spill Response involving Clapper Rails
- d. Protocol for Wildlife Response at the Farallon Islands NWR.
- e. Biosecurity Requirements for the Channel Islands National Park
- f. Sea Otter Oil Spill Contingency Plan
- g. Wildlife-Specific Safety Plan

APPENDIX IIa

GUIDELINES FOR SPILL RESPONSE INVOLVING SNOWY PLOVERS

The Pacific Coast population of the Western Snowy Plover (*Charadrius alexandrinus nivosus*) is listed as Threatened under the Federal Endangered Species Act. Because Snowy Plovers occur on beaches throughout California, there is a strong possibility that Snowy Plovers could be affected during oil spill response. The USFWS and DFG have a cooperative agreement that allows for the collection of sick or injured (including oiled) listed species for rehabilitation (Appendix V), and USFWS and NMFS conduct emergency Section 7 consultations during spill response for potential impacts to listed species incidental to response activities (e.g., disturbance to listed species from clean-up activities; See Section 3600.2). The guidelines here are provided to reduce negative impacts to Snowy Plovers as much as possible. It is important to consider potential collateral damage associated with spill response, and to balance the need for effective response with the need to not cause further harm to listed, rare, and declining species.

Background Natural History

The Western Snowy Plover is a small shorebird that nests on beaches, salt flats, levees around salt ponds, river gravel bars, and other similar habitats. Western Snowy Plovers nest in California between February and September (primarily between late March and late August), and occur statewide on coastal beaches year-round. Nests consist of three well-camouflaged eggs laid in a small depression directly on the sand. Adult plovers share incubation duties for approximately 30 days until the eggs hatch; after hatching, the precocial chicks leave the nest within a few hours, and are attended by the male parent for the next month until they are able to fly. Females usually leave to breed with another male; both males and females typically nest at least twice per breeding season. Adults and chicks feed on flies and other invertebrates, often associated with kelp wrack. In California, we have both resident and migrant Western Snowy Plovers; in winter, some local breeders migrate south (e.g., to Mexico), and at the same time, wintering populations are augmented with migrants from inland-breeding populations.

Distribution

Western Snowy Plovers nest on many beaches along the California coast, but they are most abundant in the Monterey Bay area, the central coast (Cayucos to Lompoc), Ventura County, and San Diego County. Nesting sites may vary from year to year, thus it is important to check with local experts regarding the status of Snowy Plovers in any given area. **USFWS in Arcata (Tel: 707-822-7201)** maintains a list of experts for each Recovery Unit throughout the range of the listed population. These experts, who conduct intensive monitoring of nesting sites, are typically contractors or non-profit groups, and hold section 10(a)(1)(A) recovery permits for monitoring Western Snowy Plovers. The USFWS in Arcata should be contacted to determine who the current local experts are for a given area, and those experts should be contacted to get information on current status of Snowy Plovers in that area.

Seasonal Considerations

The primary concern regarding collateral damage during spill response is during the nesting season, which should be considered to run from February 15 through September 31. Most nesting occurs from April through July, with chicks present through August, but nests have been recorded as early as February, and pre-fledging chicks may be present through September. During the nesting season, there is concern that eggs or chicks may be harmed.

During the non-breeding season (October 1 through February 14), Snowy Plovers may be disturbed by response activities, but the primary concern for harm is potential interactions with fast-moving vehicles. There are records of adult plovers being struck by vehicles, especially at night or during low-light conditions.

Disturbance Associated with Spill Response

Human activity during the breeding season (March through September) near Snowy Plover nests or chicks can lead to abandonment of those nests or chicks. Before any activities are planned within potential Snowy Plover habitat, the local experts (see Distribution, above) should be contacted regarding the species' status locally. Based on the locations of active nests or young broods (chicks with an adult), responders be directed to reduce disturbance as much as possible.

Disturbed adults may leave a nest, and may even abandon a nest if disturbance persists for an extended period (e.g., more than 30 minutes). Drifting windblown sand may cover unattended nests, also resulting in abandonment by the adult, and unattended eggs may be exposed to inclement weather. Adults with chicks may respond to disturbance by attempting to lure humans away from the chicks, which can result in separation and loss of the chicks from attending adults.

Responders should keep in mind that not all nests or chicks will be within fenced areas. In particular, chicks and adults often feed near the high-tide wrack line, outside of fenced areas. When disturbed, chicks may crouch and hide on the lower beach. Eggs and chicks can be inadvertently crushed by trampling and by vehicles. Thus, it is extremely important to be aware of the potential presence of Snowy Plovers when operating vehicles on the beach.

Impact Minimization

If local experts have indicated that Snowy Plover nests or chicks may be of concern during spill response, the following guidelines should be followed:

Nesting Season (February 15 through September 30)

- 1. All responders, including Recovery & Transportation personnel, will be informed of the potential for Snowy Plovers to be impacted, and of measures (below) intended to reduce potential impacts.
- 2. Local experts will convey (typically through the Recovery & Transportation Coordinator) which areas may contain nests or chicks.

- If possible, all response personnel (SCAT teams, clean-up crews, NRDA teams, and wildlife recovery & transportation teams) operating in geographic divisions that could have nesting Snowy Plovers should be accompanied by a permitted (with a Section 10 recovery permit) local Snowy Plover monitor who would be able to direct non-essential activities away from nests or chicks.
- 4. All activities near Snowy Plover nests or chicks should occur on the lower beach (wet sand), if possible.
- 5. If vehicles are used near Snowy Plover nests or chicks, speed should be kept to less than 15 mph, and vehicles should remain on the lower beach (wet sand), if possible. If it is not possible to remain on the lower beach (e.g., it is high tide), responders should stop every 100 m and scan ahead with binoculars to look for Snowy Plovers adults that may be attending chicks. The number of vehicles and number of vehicle trips should be reduced to the maximum extent practicable.
- 6. If chicks, adults tending chicks, or "broody" adults (adults with chicks will often try to lure threatening intruders away with broken wing or tail-drag displays) are seen, responders should move cautiously away from that area, if feasible, to avoid separating chicks from parents.
- 7. Responders should remain outside of any fenced area, or any other area marked as closed for Snowy Plovers, unless they are told by local experts that there is no concern in that particular area.
- 8. Any Snowy Plover nest or individual inadvertently harmed during spill response should be collected, and the situation should be reported to the Recovery & Transportation coordinator, who will pass the information on to the Wildlife Branch Director and the USFWS.

Non-breeding Season (October 1 through February 28)

During winter, Snowy Plovers roost and feed on coastal beaches, but there is substantially less concern regarding their disturbance during emergency spill response. If disturbed, they may move out of the way, but will likely not suffer long-term harm (although repeated disturbance during cold/inclement weather may affect body condition, particularly if plovers are oiled). Wintering plovers are often grouped, and use micro-features such as footprints and vehicle tracks to stay out of the wind; this behavior also makes them more cryptic and increases the chance that they will be run over by vehicles (particularly in low-light conditions). Between October 1 and February 14, and/or if local experts state that no local nesting is occurring, responders should still drive slowly on the beach to avoid running over roosting plovers.

Response for Oiled Snowy Plovers

Snowy Plovers generally occur higher on the beach than other shorebirds, and are thus somewhat less susceptible to oiling. However, Snowy Plovers are regularly oiled during large spills, usually on their legs and bellies. In most cases, local experts (see above) will be contracted for reconnaissance of Snowy Plovers, to determine if any have become oiled. If any oiled Snowy Plovers are detected, the Recovery & Transportation Coordinator should be contacted, who will consult with local experts and/or the USFWS regarding response actions. In some cases, capture and rehabilitation may cause more stress to the bird than a small

amount of oiling. Factors that should be considered in the decision of whether to trap a bird for rehabilitation include:

- Degree of oiling
- Behavior (e.g., excessive preening; lethargic behavior)
- Nesting status

During the nesting season, oiled adults may pass the oil on to eggs or chicks, compounding the problem; however, capture of adults during the nesting season could also lead to the loss of that bird's active nest or dependent chicks. Ideally, local experts will know the nesting status of individually marked birds to aid in such decisions; in some cases it may be possible to collect eggs or chicks for hatching and rearing in captivity (with prior approval of the USFWS).

If it is determined that adults should be captured for cleaning and rehabilitation, the capture should ideally be conducted by an expert with a section 10(a)(1)(A) permit for capturing and handling Western Snowy Plovers. Snowy Plovers are typically captured using noose mats (segments of hardware cloth with multiple monofilament nooses attached), although mist nests or other methods may be used in some instances. Banding and monitoring may be warranted to determine survivorship and potential sub-lethal effects (e.g., reproductive effects) related to the spill.

APPENDIX IIb

GUIDELINES FOR SPILL RESPONSE INVOLVING LEAST TERNS

The Pacific California Least Tern (*Sterna antillarum browni*) is listed as Endangered under the both the Federal and California Endangered Species Acts, and is listed as Fully Protected by DFG. Because Least Terns nest on beaches in central and southern California, there is a strong possibility that Snowy Plovers could be affected during oil spill response. The USFWS and DFG have a cooperative agreement that allows for the collection of sick or injured (including oiled) listed species for rehabilitation (Appendix V), and USFWS and NFMS conduct an emergency Section 7 consultation for potential impacts to listed species incidental to response activities (e.g., disturbance to listed species from clean-up activities; See Section 3600.2). The guidelines here are provided to reduce negative impacts to Least Terns as much as possible. It is important to consider potential collateral damage associated with spill response, and to balance the need for effective response with the need to not cause further harm to listed, rare, and declining species.

Background Natural History

The California Least Tern is a small seabird that nests on beaches, salt flats, levees around salt ponds, and other similar habitats. California Least Terns nest in California between April and September and migrate south out of California during the non-breeding season. Nests consist of two or three well-camouflaged eggs laid in a small depression directly on the sand. Adults incubate the eggs for approximately 30 days until the eggs hatch. After hatching, the chicks remain in the vicinity of the nest, where they are fed fish by their parents. Adults forage in bays, ponds, and nearshore marine habitats.

Distribution

California Least Terns nest at selected sites between the San Francisco Bay area and the Mexico border. Nesting sites may vary from year to year, thus it is important to check with local experts regarding the status of Least Terns in any given area. **Nancy Frost of CDFG (Tel: 858-467-4208) and/or the local USFWS field office** maintain a list of local monitors of Least Terns. These experts, who conduct intensive monitoring of nesting sites, are typically contractors or non-profit groups, and hold section 10(a)(1)(A) recovery permits for monitoring California Least Terns. CDFG or USFWS should be contacted to determine who the current local experts are for a given area, and those experts should be contacted to get information on current status of Least Terns in that area. In many cases, Least Terns and Western Snowy Plovers co-occur; thus, measures to minimize effects to both species can be achieved simultaneously.

Seasonal Considerations

The concern regarding collateral damage during spill response is during the nesting season, which should be considered to run from April 15 through September 31. During the nesting season, there is concern that eggs or chicks may be harmed, and there is potential for adults to collide with fast-moving vehicles.

Disturbance Associated with Spill Response

Human activity during the breeding season near Least Tern nests or chicks can lead to abandonment of those nests or chicks. Before any activities are planned within potential Least Tern habitat, the local experts (see Distribution, above) should be contacted regarding the species' status locally. Based on the locations of active nests, responders can be directed to reduce disturbance as much as possible.

Responders should keep in mind that although most nesting areas are fenced and marked, not all nests or chicks will be within fenced exclosures. Eggs and chicks can be inadvertently crushed by trampling and by vehicles; it is thus important to be aware of the potential presence of Least Terns when operating vehicles on the beach.

Impact Minimization

If local experts have indicated that Least Tern nests or chicks may be of concern during spill response, the following guidelines should be followed:

- 1. All responders, including Recovery & Transportation personnel, will be informed of the potential for Least Terns to be impacted, and of measures (below) to reduce potential impacts.
- 2. Local experts will convey (typically through the Recovery & Transportation Coordinator) which areas may contain nests or chicks.
- 3. If possible, all response personnel (SCAT teams, clean-up crews, NRDA teams, and wildlife recovery & transportation teams) operating in geographic divisions that could have nesting Least Terns should be accompanied by a permitted (with a Section 10 recovery permit) local Least Tern monitor who would be able to direct non-essential activities away from nests or chicks.
- 4. All activities near Least Tern nests or chicks should occur on the lower beach (wet sand), if possible.
- 5. If vehicles are used near Least Tern nests or chicks, speed should be kept to less than 15 mph, and vehicles should remain on the lower beach (wet sand), if possible. If it is not possible to remain on the lower beach (e.g., it is high tide), responders should stop every 100 m and scan ahead with binoculars to look for Least Terns on the beach. The number of vehicles and number of vehicle trips should be reduced to the maximum extent practicable.
- 6. Responders should remain outside of any fenced area, or any other area marked as closed for Least Terns, unless they are told by local experts that there is no concern in that particular area.
- 7. Any Least Tern nest or individual inadvertently harmed during spill response should be collected, and the situation should be reported to the Recovery & Transportation coordinator, who will pass the information on to the Wildlife Branch Director and the USFWS.

Response for Oiled Least Terns

Least Terns are at risk of oiling if they forage in nearshore waters that have been oiled. If any oiled Least Terns are detected, the Recovery & Transportation Coordinator should be contacted, who will consult with local experts and/or the USFWS regarding response actions, likely capture and cleaning. Factors that should be considered in the decision of whether to trap a bird for rehabilitation include:

- Degree of oiling
- Behavior (e.g., excessive preening; lethargic behavior)
- Nesting status

During the nesting season, oiled adults may pass the oil on to eggs or chicks, compounding the problem; however, capture of adults during the nesting season could also lead to the loss of that bird's active nest or dependent chicks. In some cases it may be possible to collect eggs or chicks for hatching and rearing in captivity (with prior approval of the USFWS).

If it is determined that adults should be captured for cleaning and rehabilitation, the capture should ideally be conducted by an expert with a section 10(a)(1)(A) permit for capturing and handling California Least Terns.

APPENDIX IIc

GUIDELINES FOR SPILL RESPONSE IN CLAPPER RAIL HABITAT

Clapper Rails (*Rallus longirostris*) are secretive marsh-dwelling birds. There are two subspecies listed under the Federal Endangered Species Act on the California coast: the California Clapper Rail (*R. I. obseletus*), and the Light-footed Clapper Rail (*R. I. flavipes*). If spill response in California involves any activities in coastal marshes, there is a possibility that Clapper Rails could be affected. Several other listed species, including the salt marsh harvest mouse (*Reithrodontomys raviventris*) in San Francisco Bay, and the Belding's Savannah Sparrow (*Passerculus sandwichensis beldingi*) in southern California, may co-occur with Clapper Rails in this habitat.

The USFWS and DFG have a cooperative agreement that allows for the collection of sick or injured (including oiled) listed species for rehabilitation (Appendix V), and DFG consults with USFWS and NFMS during spill responses through an emergency Section 7 consultation for potential impacts to listed species incidental to response activities (e.g., disturbance to listed species from clean-up activities; See Section 3600.2). These guidelines are provided to reduce negative impacts to Clapper Rails and other marsh-nesting species as much as possible. It is important to consider potential collateral damage associated with spill response, and to balance the need for effective response with the need to not cause further harm to rare and declining species.

Background Natural History

California Clapper Rails occur only in marshes in the San Francisco Bay area, and Lightfooted Clapper Rails occur only in marshes along the southern California coast, from Carpenteria south to Mexico. Both subspecies occur in tidal salt marsh, and occasionally in diked or brackish marshes. They forage on invertebrates such as crabs and bivalves, and are very secretive, usually remaining hidden in vegetation or in marsh channels. Clapper Rails nest from approximately March through August. Nests are built on or near the ground, hidden in marsh vegetation. Clapper Rails occur in coastal marshes year-round.

Distribution

Clapper Rails occur in coastal marshes in San Francisco Bay and in southern California. It is important to check with local experts regarding the status of Clapper Rails in any given area. In the San Francisco Bay area, the **San Francisco Bay NWR (Tel: 510-792-0222)** is aware of the current distribution of the California Clapper Rail. In southern California, the **USFWS Ventura Field Office or Carlsbad Field Office** can be contacted regarding the current distribution of the Light-footed Clapper Rail.

Seasonal Considerations

The primary concern regarding collateral damage during spill response is during the nesting season, which should be considered to run from March 1 through August 31. During the

nesting season, there is concern that eggs or chicks may be harmed by trampling, or nest abandonment could occur.

During the non-breeding season (September 1 through February 28), there is still concern that individuals could be trampled.

Disturbance Associated with Spill Response

Human activity during the breeding season (March through August) near Clapper Rail nests could lead to abandonment of those nests or chicks, or direct trampling. Before any activities are planned within potential Clapper Rail habitat, the local experts (see Distribution, above) should be contacted regarding the species' status locally to allow responders to reduce disturbance as much as possible.

Nests are typically well hidden in vegetation, and adults and juveniles have also been known to crouch and hide in vegetation in response to threats such as people in their habitat. Thus, it is possible (and not unheard of) for humans to trample and injure or kill adult Clapper Rails hiding in marshes.

If local experts have indicated that Clapper Rails may be of concern during spill response, the following guidelines should be followed:

- 1. All responders, including Recovery & Transportation personnel, will be informed of the potential for Clapper Rails to be impacted, and of measures (below) to reduce potential impacts.
- 2. Local experts will convey (typically through the Recovery & Transportation Coordinator) which areas may be occupied.
- 3. If possible, all potential occupied habitat will be avoided altogether. Salt marshes are sensitive habitats that can often be damaged more by response actions that by oil spills. Response actions should focus on preventing oiling of this sensitive habitat, and clean-up and wildlife response at the margins of the marsh (e.g., by boat).
- 4. If it is necessary for some reason to enter a marsh that may be occupied by Clapper Rails, all personnel entering the habitat should be accompanied by a Clapper Rail expert (i.e., someone holding a 10(a)(1)(A) recovery permit), who will direct personnel how to best avoid impacts (e.g., through carefully watching where each foot is placed).
- 5. Any Clapper Rail nest or individual inadvertently harmed during spill response should be reported to the Recovery & Transportation coordinator, who will pass the information on to the Wildlife Branch Director and the USFWS.

Response for Oiled Clapper Rails

If reconnaissance teams or recovery & transportation teams determine that a live Clapper Rail is oiled, the Recovery & Transportation Coordinator will consult with local experts and/or the USFWS regarding response actions. In some cases, capture and rehabilitation may cause more stress to the bird than a small amount of oiling. Factors that should be considered in the decision of whether to trap/capture a bird for rehabilitation include:

- Degree of oiling
- Behavior (e.g., excessive preening; lethargic behavior)
- Nesting status

During the nesting season, oiled adults may pass the oil on to eggs or chicks, compounding the problem; however, capture of adults during the nesting season could also lead to the loss of that bird's active nest or dependent chicks. If it is determined that adults should be captured for cleaning and rehabilitation, the capture should ideally be conducted by an expert with a 10(a)(1)(A) permit for capturing and handling Clapper Rails.

APPENDIX IId

PROTOCOL FOR WILDLIFE OPERATIONS AT THE FARALLON ISLANDS NWR

Summary

Due to the sensitivity of the resources at risk on the South Farallon Islands (SFI), these protocols were developed to determine what recovery and transportation activities would be appropriate, what procedures would be followed for data collection and reporting, and what activation criteria would trigger these protocols. An earlier version of these protocols was developed in partnership with the US Fish and Wildlife Service (USFWS), California Department of Fish and Game Oil Spill Prevention and Response (OSPR), Oiled Wildlife Care Network (OWCN), NOAA Gulf of the Farallones National Marine Sanctuary (NOAA), National Marine Fisheries Service (NMFS), and US Coast Guard (USCG) to prepare for the Luckenbach vessel recovery. In keeping with the site safety plan for any response, all operations will be conducted in a safe and appropriate manner.

The Farallones National Wildlife Refuge (FNWR) is managed under the San Francisco Bay NWR Complex headquarters in Fremont/Newark, CA (Contact = Farallon Refuge Manager, 9500 Thornton Ave., Newark, CA 94560; 510-792-0222). The USFWS has a cooperative agreement with PRBO Conservation Science to staff the island "24/7", conduct biological monitoring, and other caretaking duties. PRBO staff biologists or interns would be the primary personnel involved in conducting activities outlined below. (Contact = PRBO, 3820 Cypress Drive #11, Petaluma, CA 94954; 707-781-2555).

Wildlife Operations for spill response on the Farallones involve two potential activities: Reconnaissance, and Recovery & Transportation (discussed below). In general, Recovery & Transportation of oiled wildlife will NOT be conducted on the Farallones, due to the sensitivity of breeding seabirds (and their habitats), breeding and hauled-out pinnipeds, and the difficult logistics of transporting animals back to the mainland.

Reconnaissance

Routine Monitoring Activities

PRBO personnel routinely record any oiled wildlife observed either on the island or in waters near the shoreline in the course of conducting their daily monitoring, research and other duties. PRBO personnel conducting weekly pinniped surveys, daily shorebird surveys (fall to spring only), daily seabird watches, elephant seal tagging during the winter, seabird monitoring during the spring/summer, and shark watches during the fall, will be alert for the presence of oiled wildlife. When encountered, the species, location, and % of body oiled are noted and recorded in the Island Journal daily.

Information on oiled wildlife is summarized from the Island Journal at the end of each month for the monthly report. This information will be provided monthly via email to the USFWS [gerry_mcchesney@fws.gov], OWCN [mhziccardi@ucdavis.edu], and OSPR [lhenkel@ospr.dfg.ca.gov].

Increased Reporting

If one of the following occurs, island personnel will send weekly reports of oiled wildlife observed to the e-mail list above:

- 1) Three or more birds observed on/around SFI per day
- 2) Ten or more birds observed on/around SFI per week
- 3) Increased occurrence of oiled wildlife on mainland shorelines triggers a Recovery & Transportation effort by OSPR or OWCN. In this case, a request for heightened reporting will be sent by OSPR to the Refuge Manager, who will request weekly reports from the island.

Daily reports MAY be requested if the number of birds encountered on SFI is three or more per day, or if an oil spill is reported.

Increased Reporting will cease, and frequency of reporting will return to monthly, when the number of oiled wildlife falls below the above thresholds for two continuous days, or when informed by the Wildlife Branch Director* or the Refuge manager that weekly reports are no longer needed.

[* as described in earlier sections of this Wildlife Response Plan, the *Wildlife Branch Director* is a position established during spill response, which would typically be staffed by OSPR personnel]

Heightened Awareness Protocols

Heightened awareness protocols will be activated if any of the below circumstances occur. Notification and communications between the USFWS Refuge Manager, PRBO Farallon Program Manager, OSPR Wildlife Branch Director and OWCN Recovery & Transportation Coordinator will be made as necessary to implement these protocols. These actions will be under the Wildlife Branch of an active spill response, and will thus be covered financially by the Responsible Party, or per the guidelines for mystery spills (Appendix Id).

- 1. If more than 20 oiled birds and/or mammals are observed by SFI biologists during a week
- 2. If an oil spill or release occurs in the vicinity of SFI, or has a trajectory with the potential of affecting wildlife on the Farallon Islands
- 3. If greater than 30 oiled birds and/or mammals are captured during a 72 hour period on the mainland between Bodega Bay and Monterey.

Heightened awareness protocols involve the following activities:

- Twice each day, 15 minute visual surveys will be conducted to detect live, sub-lethally oiled animals on the water from the following observation points: East Landing, North Landing. If oiled wildlife are observed, the species, location of the oil, and % body covered with oil will be noted and reported.
- Once each day, "shoreline surveys" will be conducted to detect dead and sub-lethally oiled wildlife at accessible places where they are likely to wash up, such as: Sea Lion

Cove, Sewer Gulch, Garbage Gulch, Sea Pigeon Gulch, North Landing, and others as sea and weather conditions and wildlife disturbance issues permit (approx. length of survey: 1-1/2 hrs).

- Birds and mammals in monitored colonies/rookeries will be observed closely for signs of oil. If oiled birds are observed, the species, location of animal, location of the oil on the body, and % body covered with oil will be noted and reported.
- Documentation of oiled animals will be conducted and will include taking photographs and oiled feather/fur samples of recovered deceased animals.
- Oiled bird and mammal numbers will be reported daily via email to USFWS, OWCN, and OSPR. If greater than 60 oiled animals are observed in a single day, phone notification should be made to the OWCN (pager: 916-556-7509). Daily phone conferences including the Refuge Manager, PRBO, and the Wildlife Branch Director (or designee) may be warranted.

Heightened awareness protocols will be deactivated when conditions drop back below threshold levels for two consecutive days or when otherwise directed by the Wildlife Branch Director (or designee) or by the Refuge Manager.

Recovery and Transportation

Shore Based Island Recovery & Transportation Operations: The Entire Year

There will typically be no recovery & transportation activities on SFI. This determination was made based on the large numbers of breeding birds on the island (ca. 300,000) and the potential for large scale disturbance and destruction of sensitive breeding habitat. Post-breeding season concerns include disturbance to visiting seabirds that attend nesting areas (e.g., Common Murres), crushing auklet nesting burrows, disturbance to pinnipeds, and logistical constraints (e.g., transportation of oiled wildlife to the mainland).

Due to extreme sensitivity of SFI wildlife and habitat to human disturbance, recovery & transportation procedures would likely negatively impact more seabirds than the small number that would benefit through treatment and rehabilitation. However, if a large proportion of the SFI Common Murre population is affected by an oil spill, the potential for island recovery & transportation may be re-evaluated, based on the following guidelines and criteria:

If greater than 300 oiled live Common Murres are observed on the island over a 3 day period, an emergency meeting may be convened between USFWS, PRBO, OSPR, and the OWCN to evaluate whether island-based recovery & transportation operations will be undertaken. An island-based search effort will only be conducted if it is determined that 1) a recovery effort can be conducted in a way that will not significantly disturb wildlife or habitats; 2) the benefits of a recovery effort will outweigh any negative impacts to wildlife and habitats; 3) sufficient island resources exist to support the recovery effort; and 4) logistics associated with temporary housing of birds on the island and transportation of birds and personnel can be accomplished.

Boat-based Recovery & Transportation Operations around Farallon Islands

If 60 or more oiled animals are observed within a 3 day period, boat-based collection of oiled wildlife may be considered for waters around the Farallon Islands. The Wildlife Branch

Director in consultation with USFWS and the Recovery & Transportation Group Supervisor will determine the appropriateness of such activities. All activities, personnel and resources necessary will be provided by the Unified Command for the spill. Support from SFI should not be counted on due to resource, logistical, and operational constraints. Transportation for personnel and oiled wildlife would need to be arranged. Note that there is a "special closure" area around much of Southeast Farallon Island prohibiting boats from approaching within 300' of the island; permission will need to be granted by the California Department of Fish and Game (in this case, through OSPR, after consultation with USFWS) to enter this closure.

Seabird Breeding Season Protocols (March 15-August 15)

Boat operations during the seabird breeding season will only be conducted if: 1) it is deemed safe and necessary by the Wildlife Branch Director in consultation with the USFWS and the Unified Comman, and 2) it is determined (in consultation with the Refuge Manager) that boat recovery can be conducted in such a way that it will not disturb wildlife on the refuge. During the breeding season, special caution adjacent to permitted search areas needs to be exercised to avoid flushing birds from nest sites and pinnipeds from breeding areas. It is a violation of federal law to disturb wildlife on a National Wildlife Refuge without a permit (50CFR 27.51). Prior to conducting boat operations, seabird breeding sites as marine mammal breeding or haul out locations will be verified and all exclusion zones must be avoided.

During boat operations, island personnel will monitor the response of wildlife on the island. If there is any disturbance, the Refuge Manager will be immediately notified. The boat recovery operation may be directed to cease or modify its operation if disturbance has occurred.

Seabird Post-breeding Season Protocols (August 16-March 14)

Boat operations may be conducted as long as they can be conducted in such a way that will not disturb wildlife on the Refuge. It is a violation of federal law to disturb wildlife on the refuge (50CFR 27.51). Prior to conducting boat operations, the Wildlife Branch Director shall ensure that the following procedures are followed: 1) a determination shall be made that boat recovery is appropriate and necessary and can be conducted in a safe manner; 2) the Refuge Manager shall be contacted to verify bird and pinniped activity and other sensitive wildlife areas on the island; and 3) maps and other directional information shall be provided to the boat crews so that exclusion zones and other sensitive areas can be avoided.

Marine Mammal Recovery & Transportation

If oiled marine mammals are observed, the Wildlife Branch Director will consult with the NMFS Marine Mammal Stranding Coordinator (Joe Cordero) and the SFI marine mammal biologist to discuss if further evaluation is warranted. If necessary, the mammal biologist and personnel from OWCN or OSPR will perform an animal capture evaluation and make recommendations to NMFS. Upon approval from NMFS, capture procedures will be planned and undertaken.

APPENDIX IIe

Biosecurity Protocols: <u>Preventing the introduction of non-native species</u> <u>to Channel Islands National Park</u>

Background and Rationale

The Channel Islands National Park was established to conserve the rich biological ecosystems of five islands and nearby rocks and islets. The naturally small populations found on islands can be easily driven to extinction by new introductions and, therefore, islands are unusually vulnerable to the impacts of new invaders.

It is much more cost effective to prevent the arrival of introduced species than to attempt to eradicate after arrival. In many cases, it may be impossible to eliminate a pest once it has arrived.

Protocols

Personal Gear:

- Maximum use of hard sided boxes. Any cargo packaged and stored overnight must be stored in a hard-sided box. Food may only be stored in containers that are totally sealed (i.e. hard-sided box with a tight fitting top and no holes). The park has purchased a number of plastic boxes with lids that can be used by anybody traveling on park boats or flights.
- Minimize use of megabags. Megabags need to be shaken out prior to each loading. They need to be clean. Megabags should never be loaded except immediately prior to being slung onto a boat. No supplies left in a megabag overnight will be loaded onto a boat without first unloading and inspecting all of the gear.
- No corrugated cardboard boxes may be used to transport food. No corrugated cardboard boxes that are second-hand use (i.e. banana boxes) may be used for any reason.
- All other corrugated cardboard is discouraged. However, items (not food) in original cardboard packing (preferably sealed) may be used. The park will assess the level of risk that is posed by new boxes.
- Personal gear should be stored in clean, pest-free conditions at home. Gear should be cleaned and packed. Boots, sleeping bags, tents, nets should be cleaned prior to packing.
- All footwear, clothing, and gear (especially Velcro, shoelaces, cuffs, and boot lugs) should be clean and inspected for seeds and soil before departing for the islands, when boarding boats, and when moving between islands.

Equipment and Supplies:

• Equipment (large and small) should be stored and transported in a manner which prevents the attraction or transport of seeds, invertebrates, vertebrates and pathogens. Wherever possible, gear should be loaded into, stored and transported in containers with tight fitting lids that can prevent access by mobile species such as invertebrates and vertebrates (such as rodents). Corrugated cardboard boxes should

be avoided to transport equipment and gear as the corrugations provide hiding places for invertebrates such as earwigs, beetles, and ants.

- Gear and equipment should NOT be left or stored where it is at risk for attracting and harboring potential non-native species prior to departing. For example, leaving large equipment in the open is a dangerous practice; it provides cover and food for rodents and insects. Gear that is left out in the open may also be exposed to potential weed seeds blown around or carried by other species. Types of safe storage units include plastic or metal containers with tight fitting lids, conex boxes, inside park buildings, or cold (freezer) storage.
- During the loading and unloading process all containers used in transport (e.g. dumpsters) should be cleaned of any item that may have spilled, especially foodstuffs, plant materials and soil. This practice will reduce the risk of attracting insects, rodents or other pest species

Lumber and Wood Products:

- Lumber should only be used if it is clean, new, processed lumber from California. CAUTION: California Pine could contain blister rust or pitch canker and California Oaks could have the pathogen that causes Sudden Oak Death. All lumber must be certified pest and pathogen-free by either the distributor or the Park before use on the islands.
- Bundled lumber should be taken apart, inspected thoroughly, and restacked before leaving the mainland as it could harbor animals and/or seeds. The only exception is if a wholesale supplier has certified lumber pest and pathogen-free and it is tightly bundled and closely packed. Ideally, lumber should be inspected and cleaned before bundling.
- Under no circumstances should firewood or any unprocessed lumber with bark be allowed on the Channel Islands. Bark can provide habitat to many invertebrates and could carry pathogens such as pine blister rust, pitch pine canker, and Sudden Oak Death.
- All wood products should be processed and ideally treated, with no traces of bark or soil.

Waste:

• The build-up and disposal of waste is a significant issue on the Channel Islands. A waste management and disposal plan should be designed with CINP input and buyoff as early as possible in the response.

Dumpsters:

- Dumpsters are a large risk for transport of non-native animals. Whenever possible, dumpsters should not be used for personal food wastes. These should be taken off by the individual generating the waste.
- Dumpsters may only be used for construction and/or spill clean-up projects and will be located in a manner that they will not be used for food materials.
- Under no circumstances should dumpsters go to the islands with any garbage. The inside and outside, including the wheels, of the dumpsters should be pressure washed and treated with a disinfectant solution before leaving the mainland.

- Dumpsters must be inspected, emptied, and cleaned before departing the mainland for the islands.
- Under no circumstances should dumpsters move between islands.

Ground Vehicles:

- All vehicles should be washed and inspected prior to departure, especially earth moving and heavy equipment such as vehicles, tractors, shovels, and associated construction equipment. In particular, equipment should be cleaned of soil and vegetative matter before being leaving their departure point, be this mainland or island.
- Heavy equipment (especially construction and earth moving equipment) should not be allowed to move between islands without: 1) being transported first to the mainland and cleaned; or 2) being cleaned on island prior to moving. In some situations it may be necessary to clean equipment while at sea but this should not be routine. Not only is this difficult and dangerous, the boat itself could become a vector for removed contaminants.
- All vehicles should be washed and inspected to ensure no transport of soil or vegetative matter. Using a hoist for washing is ideal; special attention should be paid to the undersides and insides of vehicles.

Vessels:

- Every boat shall have armed bait boxes that are checked monthly. Also, sticky traps should be deployed on every boat and changed monthly.
- Boat decks should be washed clean between cargo runs. No soil or other debris should remain on a boat.
- Any sign of rodents on a boat should be reported to the Superintendent.
- Any landing craft should be trapped intensively using a combination of bait boxes, snap traps, and sticky traps when a load is placed on the boat.
- No scrubbing of boat bottoms at the islands. Vessels should be cleaned in the harbor or offshore.

Planes:

- Planes should follow the same rules for containers and food storage as do boats.
- Planes should be maintained in a clean manner and routinely be swept out.
- The presence of yellow star-thistle at the landing strip at Santa Cruz Island poses a risk to the other islands. If a flight is to visit multiple islands, Santa Cruz should be the last island visited. An aircraft should never go from Santa Cruz Island to another park island.
- Planes and helicopter shall have their landing gear and passenger compartments of their aircraft cleaned and inspected prior to leaving the mainland.

Soil & Gravel

• The transportation of soil and gravel from the mainland to islands is discouraged. If material is to be transferred, it must be freshly dug and transported to an island as soon as possible. Material that is held on the mainland must be tarped to protect from non-native seeds. The site where soil or gravel is deposited on an island will be mapped and provided to the Chief of Natural Resource for monitoring.

Education

• Education is the best defense against the introduction of non-native plants and animals to the islands. Prior to responders departing for the islands, CINP

personnel shall give an overview of the dangers and precautions necessary to mitigate those dangers to response personnel.

APPENDIX IIf

SEA OTTER - OIL SPILL CONTINGENCY PLAN FOR CALIFORNIA July 2009 Version

General

The decision to conduct any capture and rehabilitation effort for sea otters will be made by the Wildlife Branch Director in the Unified Command (UC) after consultation with CDFG-OSPR and the USFWS. The Oiled Wildlife Care Network (OWCN) and/or OSPR will make all personnel call-outs. Capture and handling of sea otters will be by UC approved personnel only which will generally be trained OSPR, U.S. Geological Survey (USGS) and/or the Monterey Bay Aquarium (MBA) staff. Captive care and rehabilitation will be by personnel from OSPR, U.C. Santa Cruz, MBA, U.C. Davis, OWCN and affiliated institutions.

Facilities

The primary facility in-taking oil-injured sea otters will be the CDFG's Marine Wildlife Veterinary Care and Research Center (MWVCRC) located on the west side of Santa Cruz. Up to 120 sea otters could be rehabilitated handled by the MWVCRC. Other facilities with extensive marine mammal care capability and expertise that could be called on by OWCN to cooperate in a rehabilitation program for sea otters include: 1) Monterey Bay Aquarium, up to10 otters; 2) The Marine Mammal Center (TMMC), up to10 otters; 3) Sea World, up to 10 otters; 4) Long Marine Laboratory, up to 5 otters, and 5) Aquarium of the Pacific, up to 5 otters. Portable, floating pens for holding larger numbers of rehabilitated or preemptively caught sea otters may be installed at Horseshoe Bay (in San Francisco Bay) in cooperation with the National Park Service's Golden Gate National Recreation Area (GGNRA) or at Moss Landing Harbor in cooperation with Duke Energy Power Services.

Capture and Transport

Capture and transport will be conducted by UC approved personnel only. In California, sea otters will generally be captured by Federal and/or State trustee agency led crews. Each captured sea otter will be flipper tagged (with Temple, original, cattle size ear tags) and PIT tagged (passive integrated transponder) subcutaneously in the right inguinal area. Transport kennels (#300 or #400 sky kennels) will be fitted with a raised bottom grate (to avoid further fur fouling). Shaved ice or any other form of fresh water ice (to combat dehydration) and a chew toy or toys (to combat tooth damage) would usually be provided in transport kennels. Food should be offered only if transport time is to be more than four or five hours (to lessen additional fur fouling). Sea otters should not be taken into commercial veterinary facilities containing domestic pets. Upon arrival at MWVCRC or other facility each animal will be logged in as per OWCN/OSPR protocols to ensure proper information collection and to maintain a chain of evidence.

Southern sea otters that are not visibly oiled, acting ill or abnormally, or likely to become oiled will not be intentionally captured. If questions or doubts exist on the part of the UC authorized capture crew, individual animals may be captured for further evaluation or inspection. Captured animals that do not have obvious evidence of oil or debilitation due to oil and are not at risk will be tagged, blood sampled and released.

Preemptive captures may be considered under dire circumstances at the direction of the UC and when adequate transport and holding facilities exist (see Floating Pens below). In general, preemptively captured sea otters will be held in floating pens in protected bays in the ocean for short periods of time and returned to the location where they were captured, providing it is safe.

Cleaning and Recovery

Oiled otters arriving at a rehabilitation facility will be placed in a quiet area, examined and possibly treated by the veterinarian(s) and/or animal health technicians (AHTs) on duty. Fresh water and/or fresh water ice and perhaps food will be made available during this period. (Ice usually would have also been available during transport). Only when a veterinarian on duty determines an otter is stable, will cleaning procedures be initiated. A variety of data sheets including an individual medical record will accompany each otter through the cleaning and rehabilitation process. The importance of careful data collection cannot be overemphasized.

Cleaning procedures, modified appropriately by the nature of the petroleum product and site specific equipment availability, are as follows. Sea otters to be cleaned will be anesthetized using fentanyl and midazolam or similar drugs by an experienced veterinarian and placed on the washing table. Ideally, washing tables will be equipped with one or two well aerated nozzles dispensing temperature controlled (80 to 110° F), softened, fresh water. If tar or congealed products are involved, a vegetable oil (olive or canola) may be first used to solubilize the tar. Washing will constitute a cyclic wash, rinse, wash, rinse *etc.*, with a dilute (2.5-5%) Dawn dish washing detergent and water. Rinsing will require high volumes of warm (85 to 100F) soft water. Each animal will be rinsed for 40 minutes to one hour upon completion of the washing cycle. Four to five people are required per washing table, one (with heavy gloves) specifically to hold the head-paws area. Depending on the degree of oiling, the entire washing procedure will usually take 1-1.5 hours

Animals will then be towel dried and moved to a drying table. Ideally, each drying table will be serviced by three or four air hoses with nozzles which deliver high volume, dried, temperature controlled air. Following drying, each animal will be reversed from the anesthetic and placed in a large, slat-floor kennel with a sliding top (intensive care cage) or other easy access pen for intensive care monitoring.

When fully recovered from anesthesia, and if its medical condition allows, each otter will be moved to one of the "two-otter pen-pools" (1 pool, 2 haul-outs) which will be serviced by abundant, clean, warm soft fresh water. As health and fur condition improve, otters may be moved to larger pools and sea water may be added as early as 48 hours after washing if recovery of coat water proofing is proceeding rapidly. All pools will have abundant haul-out space. It will generally take approximately 2 to 4 days for the fur to recover its water repellency.

Oily equipment (e.g., cages and dip nets) should be wiped down thoroughly with oil sorbent pads then washed with detergent and water and disinfected with a chlorine solution. Cages etc. should be steam cleaned in a proper decontamination area. All oil contaminated solid waste must be treated as hazardous waste and disposed of properly.

Small quantities of petroleum residues are allowed in domestic sewage. The City of Santa Cruz has provisionally approved disposal of oily wash water from animals with sewage. Second and additional washes may, without question, be directed into the domestic sewer system.

Feeding

Food will be offered every two to three hours around the clock for animals in intensive care and four or five times a day for animals once they enter a two-otter pool-pen or larger pool. Food will be prepared in each facility's existing food room closely coordinated by that facility's food room supervisor. Food offered will amount to 10 to 15 pounds per day per otter and consist of recently thawed clams, shrimps, sea urchins, market crabs, fish fillets, mussels, abalones, squids etc. as available. (The ink sack should be removed from each squid to prevent confusion in diagnosing enteritis). Exoskeletons and squid pens may have to be removed to prevent drain clogging. Uneaten food will be removed and discarded prior to each feeding to insure that spoiled food is not consumed. Notes on amount of food consumed, behavior and coat condition will be kept on each otter, and data sheets will be filled out at regular intervals as per OWCN protocols.

Holding

Rehabilitated otters will be held in large pools and/or floating holding pens for the minimum time possible. As soon as the contamination in the habitat has been reduced sufficiently, otters will be released.

Release

If there is negligible danger of introducing disease into the wild population and giving due consideration to possible quarantine protocols, release will be as soon as possible (to minimize the disease potential, captivity stress and human habituation) once animals are deemed physiologically and behaviorally normal, and will be released as near the original capture site as practicable (to reduce dispersal, and thereby increase survival). In almost all situations otters will be placed in transport kennels and driven to the release site in air conditioned vans.

Floating Pens

An excellent site for mooring a few or all 10 of the floating holding pens is Horseshoe Bay, which is approximately five miles away from TMMC in Sausalito and still within GGNRA. The National Park Service responded favorably to an inquiry about using the area for sea otter rehabilitation and the US Coast Guard has been helpful with drills in the past. The entrance to the salt water intake structures for Duke Energy Power Services' electric power plant, units 1 through 5, in Moss Landing Harbor, provides an alternate place to moor floating holding pens for sea otters. There is ample shore-side space to assemble and launch floating pens at both locations.

APPENDIX IIg

WILDLIFE-SPECIFIC SAFETY PLAN (Sample)

Site Safety Plan Location & Hazard ID and Control

1. Incident Name		2. Date/Time Prepared		3. Operational Period	
4. Safety Officer (Include method of contact)	4. Safety Officer (Include method of contact)		nt Commander		
6. Location		7. Attachments	7. Attachments		
			·		
8. LOCATION / ACTIVITY	9. HAZARDS	9. HAZARDS		10. PERSONAL PROTECTIVE EQUIPMENT	
Wash Room	Heat, humidity, Slip/Trips/Falls	Heat, humidity, Slip/Trips/Falls		Gloves, goggles, aprons	
Drying Room	Heat, humidity, Slip/Trips/Falls	Heat, humidity, Slip/Trips/Falls		None required	
Holding Areas	Heat, humidity, Slip/Trips/Falls		Tyvek protective clothing, gloves		
Intake/Processing	Oil exposure, Heat, animal handling	Oil exposure, Heat, animal handling		Tyvek protective clothing, gloves, goggles or safety glasses	
Conditioning Tent	Halogen lamps, Propane heaters	Halogen lamps, Propane heaters		None required	
Pool Yard	Slip/Trip/Falls		None required		
Wildlife Field Capture	Oil exposure, Heat, animal handling		Tyvek protective clothing, gloves, goggles or safety glasses		
Transportation	Oil vapors		None required		

Site Safety Plan Hazard ID/Eval/Contol

1. Incident Name		2. Date/Time Prepared	3. Operational Period	
1. Incident Name		2. Date/Time Prepared	3. Operational Period	
5. Safety Officer (Include method of contact)		5. SOSC / Incident Commander		
6. Location	6. Location		7. Attachments	
8. TASKS / ACTIVITY	9. HAZARDS	10. CONTROL MEASURES	10. CONTROL MEASURES	
Boat Ops	Water immersion	Any duties requiring work in and around water will require a life vest or appropriate floatation devices, wearing of appropriate clothing. If immersed, go out of the water as soon as possible and return to shore to change clothes.		
	Slip/Fall	Personnel working in or operating boats should wear appropriate shoes/boots designed to help maintain traction on wet surfaces. Be aware of unstable deck Avoid jumping across gaps/openings		
Use of electric equipment/tools	Electric shock Fire	Proper handling and grounding methods will be used by staff when working on or around electrical hazards. Preventive methods will be employed to reduce o eliminate potential electrical hazards. Extension cords and/or surge strips will not be "daisy chained" or strung through walls/windows		
General site activities	Lifting Material handling	Proper lifting techniques will be used when lifting/handling large and/or heavy objects. Whenever possible, loads will be broken down. When loads cannot be reduced, lifting/carrying aids or the buddy system will be used.		
	Heat stress	Workers will be informed of the hazards and symptoms of heat stress prior to work. Workers will be provided with at least 1 quart of water per hour, take appropriate rest breaks, and participate in heat stress monitoring when wearing CPC in temperatures above 70° F, A shade area will be provided for staff durin periods of potential heat stress.		

Site Safety Plan Hazard ID/Eval/Contol

1. Incident Name		2. Date/Time Prepared	3. Operational Period	
6. Safety Officer (Include method of contact)		5. SOSC / Incident Commander		
6. Location		7. Attachments		
8. TASKS / ACTIVITY	9. HAZARDS	10. CONTROL MEASURES		
General site activities (field)	Fatigue	Workers need to be able to recognize the signs and symptoms of fatigue ar possible ways to reduce its onset. Rest breaks will be taken as needed to remain mentally alert.		
	Steep or Unstable Terrain	Plan each step carefully. Do not rely on the unstable terrain to support you body weight. If you must work in this area, avoid being directly above or be others.		
Vehicles		Be aware of traffic around you. Watch for vehicles in the roadway as well as those parked or entering/exiting work or parking areas.		
Encounter with hostile / violent person		Listen to person's comments and don't argue or further aggravate situation. Ignore sarcastic remarks. Stay calm and try to control your emotions. Apologize for inconveniences and ask what you can do to help him or her. Inform enforcement personnel as soon as possible.		
	Ultraviolet radiation	Employees will be informed of the risks of sunburn and taught preventive measures for reducing injury, (blocking agents for ultraviolet light, hard hats sunglasses, etc.). Sunscreen must be applied, per the manufacturer's instructions, for protection from ultraviolet radiation.		
	Unstable or uneven surfaces Slick or slippery surfaces	Be aware of terrain and footing at all times. Sturdy work boots or appropriation footwear must be worn to provide sufficient traction and ankle support.		
	Biological Hazards (Poisonous plants, spiders, reptiles, animals and/or insects)			

Site Safety Plan Hazard ID/Eval/Contol

1. Incident Name		2. Date/Time Prepared	3. Operational Period		
7. Safety Officer (Include method of contact)		5. SOSC / Incident Commander			
6. Location		7. Attachments	7. Attachments		
8. TASKS / ACTIVITY	9. HAZARDS	10. CONTROL MEASURES			
All Terrain Vehicle (ATV) use	Collision Roll-over Hot objects	ankle boots, long-sleeve shirt and ATV (including tires, chain, fuel, o	SI-approved helmet, goggles, gloves, over-the- l long pants. The mechanical condition of your bil, lights and switches) must be inspected prior t be operated if the driver is fatigued.		
Air Operations	Helicopters	briefing should include: safety fea	v briefing from the pilot before liftoff. The atures and equipment and their location on the r underwater escape procedures when mation.		
			mbers approaching helicopters shall stay in a clear view of the pilot while approaching or		
			ould approach/depart from the FRONT of the the pilot; and shall never walk under or around		
			nats, or other gear, which might be caught in d or removed within 100 feet of operating		
		Passengers shall wear seat belts when flying over bodies of water.	Passengers shall wear seat belts at all times, and personal floatation devices when flying over bodies of water.		

Site Safety Plan Hazard ID/Eval/Contol

1. Incident Name		2. Date/Time Prepared	3. Operational Period		
8. Safety Officer (Include method of contact)		5. SOSC / Incident Commander			
6. Location		7. Attachments	7. Attachments		
8. TASKS / ACTIVITY	9. HAZARDS	10. CONTROL MEASURES			
Oiled Bird Handling	Potential to encounter elevated bacteria levels	Personnel must wear proper personal protective equipment, such as nitrile gloves and Tyvek (or similar) when handling oiled animals. Hands must be washed after handling any debris, animals or their caging material and befor eating, drinking, applying cosmetics or smoking.			
	Eye injury Cut or puncture wounds	If bitten, scratched or otherwise injured, the injury must be reported to the supervisor immediately and seek appropriate medical attention.			
		Handling and restraint techniques will vary from species to species, so an unfamiliar species should only be handled with the guidance of a more experienced supervisor. Safety glasses or goggles must be worn when han animals due to the risk of eye injury.			
		Keep birds at waist level in order to avoid injuries to the handler's face. With in mind, the bird can be moved to another area or passed to another person transferring first the body, then the head, and making sure to communicate y actions to the other person.			
		Oiled animals must always be washed by at least a two person team - never alone. One person is designated the holder and the other person is the wash Large animals should be washed by at least a three person team.			
	Toxic chemical exposure	Freshly oiled animals are often emitting vapors; therefore always maintain adequate ventilation in the vehicle to protect both humans and animals from inhaling such fumes.			
	Heat lamps Toxic vapors	Oiled wildlife handlers must recognize areas of particular potential for harm to both humans and animals, e.g., heat lamps hanging near sheets, inadequate ventilation leading to an accumulation of toxic vapors, and certain drugs or disinfectants that may have undesirable secondary effects.			

Site Safety Plan Hazard ID/Eval/Contol

1. Incident Name		2. Date/Time Prepared	3. Operational Period
9. Safety Officer (Include method of contact)		5. SOSC / Incident Commander	
6. Location		7. Attachments	
8. TASKS / ACTIVITY	9. HAZARDS	DS 10. CONTROL MEASURES	
Night Ops	Slips / Falls	Be aware of terrain and footing at all times. Workers will be equipped with flashlights and/or head lamps for each individual.	
	Hypothermia	All staff will be fully informed of the signs and symptoms of hypothermia an possible ways to reduce its onset. Workers will be equipped with weather-appropriate clothing.	

APPENDIX III FORMS

- a. Beach Search Effort Log
- b. Shoreline Wildlife Reconnaissance Survey Formc. Wildlife Care and Processing Daily Report Form
- d. Processing Unit Forms
- e. Volunteer Forms

APPENDIX IIIa SEARCH AND COLLECTION BEACH SURVEY FORM – Search Effort Log (Note: blank form available at: http://data.prbo.org/cadc2/index.php?page=oil-spillresponse-tools


FFICIC LOG				
Photo Number	Date	Notes / Comments		

PHOTOLOG

California Department of Fish and Game Office of Spill Prevention and Response				
Beach Search Effort Log				
Searchers:				
Date:				
Time Offset:				
Datum Setting:				
OSPR-NRDA Use Only Search Number:				
	Book of			

Revised June 8, 2004 L:\OSPR UNITS\Science\GPS\GPS-Birdlog.pdf





Раде 2			
Animal Collected Note: Live/Dead, GPS Coordinate, tanp Band/Tung/Unique M or V baqd/Jong/Not V or N	bontsM (nd22\t007\VTA)	Total Distance Searched	pnol / tol Smartx3 dtuo2

Revised July 1, 2004 DFG-OSPR / OWCN

Wildlife Response Plan June 2011

a	Beach Name and/or Divisions	Start Time	End Time	Lat / Long North Extreme	
E					
F					
G					
н					
	Page 3 9 əɓɐ႕				
Γ					

Lat / Long South Extreme	Total Distance Searched	Method (ATV/Foot/Scan)	Animal Collected Note: Live/Dead, GPS Coordinate, Temp Band/Tag/Unique #, Toe/Wing-Clipped Y or N

Page 4

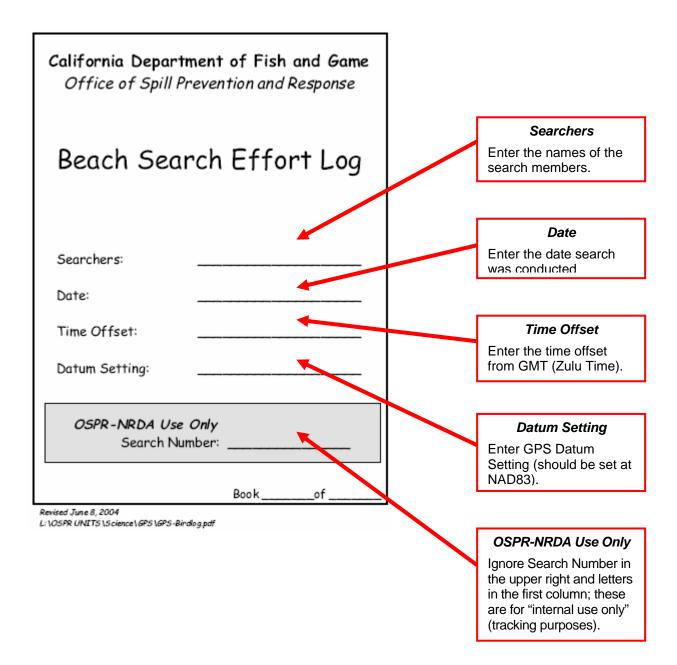


		Aneq	
			г
			к
			ſ
			I
Lat / Long North Extreme	bn3 smiT	Start Start	Beach Name and/or Divisions

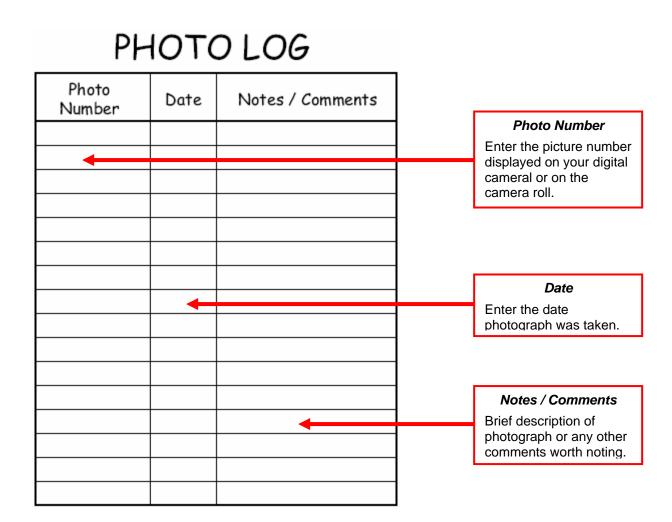
Animal Collected Note: Live/Dead, GPS Cordinate, Live/Dead Band/QoT/bigue #, Temp Band/QoT/Pinwar V no Y baqqiD-PinW/aoT	bodtsM (nd22\foo7\VTA)	Total Distance Searched	proJ / trJ smsatx3 Atuo2

SEARCH EFFORT LOG GUIDELINES

The Beach Search Effort Log documents the search effort associated with finding live and dead birds. This assists DFG analyze the effectiveness of the response and well as estimate the full impacts of the spill.



	Beach Name ind/or Divisions	Start Time	End Time	Lat / Long North Extreme]					
\vdash					-	Beach	Name and/o	r Divisions		
						Location or	Descriptive N	lame.		
ſ						Sta	nrt Time / En	d Timo	_	
L					_		d include all tin			
							your eyes op	•		
в							ne spent doub our steps. Thir			
ľ							vhen you step			
L					_	beach until	the time you	step off it.		
						lat/lon	g North & Se	outh Extrom		
С							to the endpo			
						search are	a. Ideally, the	se should be		
⊢					-		s. Thus, wher going and tu		ar	
						take a GPS	S point or othe	erwise		
D				│ ←			ne location. (N South extrem			
							East for south			
	Tot	al Distand	ce Search	ed			Tatal			
	f you entered Gl blank and we wi					t / Long n Extreme	Total Distance Searched	Method (ATV/Foot/Scan)	Animal Collected Not Live/Dead, GPS Coordin Temp Band/Tag/Unique Tae/Wing-Clipped Y or	ate,
	vell-defined cov									
c	continuous bead	ches. If you	u don't hav	e a GPS,						
•	blease estimate searched (perha	•		ich you						
		Metl	hod							
	Describe your m									
	spot" for short so									
		Animals o								
	Nrite " <i>None</i> " fo animals collecte									
	ocation noting									
	dead. For live a band or mamm									
	animal and ban	•								
	band/tag is not									
	ive animal), a ι designated on t									
	nere for chain c									
t	note any identif beach surveys	such as to	be or wing	clips. Also	88					
	note if a live/de collected (and r				00					
C	oncoleu (anu i		iocation, e							



APPENDIX IIIb. Shoreline Wildlife Reconnaissance Form

Incident Name:	Page of for this location and date
Division or General Location:	Date:
Specific Location:	Observers:
GPS Start:	Time Start:
GPS End:	Time End:
GPS Datum:	Survey Method (foot/vehicle):

Species (4-letter Code)	No. of Animals	No. Oiled	Live/Dead	Marked? (toe-clip; band)	Comments (location, recoverable, catch technique, etc.)

APPENDIX IIIc. Wildlife Branch Daily Report Form (2 pages).

WILDLIFE BRANCH SUMMARY

Spill Name:	
Report Date/Time:	
Date/Time:	
Reported	
by:	

WILDLIFE DATA											
Date	Birds Collected Alive	Birds Collected Dead	Mammals Collected Alive	Mammals Collected Dead							
Cumulative Totals	0	0	0	0							

STAFFING DATA										
Wildlife Recon Personnel	Recovery & Transportation Personnel	Care & Processing Staff	Care & Processing Volunteers	Wildlife Hazing Personnel						

Notes (T&E species, etc.):

SUMMARY:

WILDLIFE CARE & PROCESSING GROUP INFORMATION

BIRDS		CARE UN	IT INFO (Liv	e Birds)		PROCESSING UNIT INFO (Dead Birds)						
Date	Birds Collected Alive on Date	Birds Died/ Birds Oiled		Current Clean Birds in Care	Daily Birds Collected Dead	Total Dead Birds Visibly Oiled	Total Dead Birds Not Visibly Oiled	Total Dead Birds Unassessed				
Cumulative Totals 0		0	0			0	0	0	0			

Notes:

MAMMALS		CARE UNIT	INFO (Live	Mammals)		PROCESSING UNIT INFO (Dead Mammals)						
Date Mammals Collected Alive on Date		Died/ Mammals Oiled Clean Euthanized on Date Mammals Mamma		Current Clean Mammals in Care	Daily Mammals Collected/Recorded Dead	Total Dead Mammals Visibly Oiled	Total Dead Mammals Not Visibly Oiled	Total Dead Mammals Unassessed				
Cumulative Totals	0	0	0			0	0	0	0			

Notes:

APPENDIX IIId– Processing Unit Forms

Original forms available at: http://data.prbo.org/cadc2/index.php?page=oil-spill-response-tools

Species Code (XXX) Other Time Name of Proc'ed Processor (24 hr) Mammal Bird Date Proc'ed (m/dly) Circle One: Time Arrived (24 hr) Date Arrived (m/d/y) GPS Coordinates GPS Coordinates # [Field or (N) (W) Temp w Color) PCA/Index: Collection Location (Beach Name) Facility: Beach Search Number First Initial & Last Name of Collector Time Coll'ted (24 hr) Date Collected (m/d/y) Oil Spill Name: Intake Log Number (D-xxxx)

OWCN Oiled Animal Data Log: DEAD Animals

Wildlife Response Plan June 2011

Notes (any other observations, including wing/too olipping, breeding condition, contamination by petroleum products such as plastic or another specimen) Other Mammal Bird Circle One: Morgue Box# Sex Age ъ PCA/Index: Culmen / Exposed Nares to Culmen Tip (mm) (mm) Back Side of Page Bill Depth (mm) Tarsus (mm) Wing (mm) Facility: Federal Band # Sample/ Photo Taken? (Y/N) belio steriw belio raqed pelio % sning Buillo pripnavica 8 Oil Spill Name: Condition Intake Log Number (D-xxxx)

OWCN Oiled Animal Data Log: DEAD Animals (continued from front side)

Wildlife Response Plan June 2011

Last updated 19 October 2004 Date Arrived Time Arrived (m/d/y) (24 hr) Circle One: Bird Mammal Other Field Band # GPS Coordinates (W) GPS Coordinates (N) PCA/Index: Collection Location (Beach Name) Beach Search Number Facility: First Initial & Last Name of Collector Date Collected Time Coll'ted (m/d/y) (24 hr) Oil Spill Name: Intake Log Number (L-xxxx)

OWCN Oiled Animal Data Log: LIVE Animals

Wildlife Response Plan June 2011

> ا ق

Front Side of Page

Circle One: Bird Mammal Other Notes Federal Band Morgue Box Disposition Disposition Date (m/dly) Status (R,D,E,T) PCA/Index: % Oiled Photo [(1-7,99) Taken? [(N/N) Oiling Status (0-5) Species Code Band/Tag (XXXX) Color/ Number Facility: First Initial & Last Name of Examiner Processed Processed (24 hr) Time (m/d/y) Date Oil Spill Name: Intake Log Number (L-xxxx)

OWCN Oiled Animal Data Log: LIVE Animals (continued from front side)

Wildlife Response Plan June 2011

Code Key for OWCN/Wildlife Processing Unit Live & Dead Oiled Animal Data Logs

Record incident name, location, and page; circle live vs. dead. Please be sure all fields are filled in with the appropriate code.

The following list of fields are filled out by <u>receivers</u> upon the animal's arrival:

Intake #: Starting with L for live and D for dead, record the sequential i.d. number which animal was given upon arrival.

Date and Time Collected (2 fields): Date and time (24-hour format) of collection.

<u>Collector Name:</u>: Record first initial and last name of collector (from bag/box); if public, put phone number as well.

Beach Search Number: Record the official beach search code if the system is implemented.

<u>Collection Location</u>: Name of initial collection/capture location. If necessary use Notes on back for overflow.

GPS Coordinates (2 fields): Coordinates of collection/capture location.

Field Band Number: Provide # of temporary band affixed during initial collection/capture; for dead this will be only band.

<u>Date and Time Arrived (2 fields)</u>: Date and time (24-hour format) animal arrived at processing station.

The following list of fields are filled out <u>during processing</u>, not during receiving, or are transferred from other forms:

Date and Time Processed (2 fields): Date and time (24-hour format) the rest of processing (data fields below) was initiated.

Processor Name: First initial and last name of data collector for the individual animal.

Species: Standard 4-letter abbreviation; if unknown, indicate lowest taxonomic category determined (e.g. gull; alcid; bird).

<u>Temp Band/Tag #:</u> For birds enter color and number of band (i.e., B198 if Blue band #198) placed on leg (or elsewhere with string as necessary for incomplete carcasses). This is for live birds other than shorebirds, and dead birds not given a field band. For turtles or phocids, plastic NMFS tags should be fitted on the hind flipper. For otariids, tags go on front flipper

Condition: (dead log only) **1**=freshly dead whole carcass with no evidence of scavenging; **2**=freshly dead and scavenged with no body parts missing; indicate in Notes the location (e.g., breast) and degree (e.g., light, medium, heavy) of scavenging. **3**=decomposing whole carcass; **4**=body parts only - fresh (elaborate on which body parts are present in Notes); **5**=body parts only - decomposing (elaborate in Notes); **6**=dessicated, mummified carcass; **99**=not evaluated.

Extent of Scavenging: (dead log only) 0=none detected; 1=light; 2=moderate; 3=heavy

<u>Oiling Status</u>: In hierarchical order (choosing lowest number to apply), indicate presence of oil (jet fuel, diesel, gasoline, vegetable oil, fish oil or other) by: **0**=no signs of oil detected; **1**=yes, oil visually detected; **2**=yes, smell oil; **3**=yes, skin burned; **4**=unknown but skin wet/not waterproof; **5**=unknown but plumage misaligned, parted, or sticky; **99**=not evaluated.

<u>% of Bird Oiled or Sheened:</u> (dead log; for live, transferred over from medical forms) 1 = <2% of body; 2 = 2 - 25% of body; 3 = 26 - 50% of body; 4 = 51 - 75% of body; 5 = 76 - 100% of body; 6 = oil detected but extent undeterminable due to state of carcass; 7 = no oil detected but this may be due to state of carcass (i.e., partial); 99 = not evaluated or applicable (use if not visibly oiled).

Depth of Oil: (dead log only) **1**=surface (oil penetrated \leq 1/4 way down feather shaft); **2**=moderate (\leq 1/2 down shaft); **3**=deep (penetrated to skin); **99**=not evaluated or applicable (use if not visibly oiled).

<u>Where Oiled:</u> (dead log only) **1**=bill/mouth area only; **2**=body (1 spot); **3**=spotty (spots in multiple areas); **4**=waterline (keel downwards); **5**=entire body; **99**=not evaluated or applicable (use if not visibly oiled).

Feather/Oil Sample Taken?: Take a sample from oiled locations. If no apparent oil, take samples from areas frequently oiled. **Y**=feather/fur/tissue/swab sample taken; **N**=no sample taken. Shiny or dull side makes no difference. Record the following on both the envelope AND foil in which sample is placed: intake #, species code, band number, processing date, spill event name.

Photo Taken?: Y=yes; **N**=no. Write the time it was taken on photo (if polaroid); see protocols if not polaroid. In photo itself backdrop should clearly show: intake #, species code, band number, date, facility, and spill name (if designated).

Disposition Date: (live log only): Record the date of the disposition (transferred over from Post Mortality Log).

Disposition Status: (live log only): Manner in which live animals left the care of veterinarians at the facility. **R**=released; **T**=transferred for rehabilitation; **E**=euthanized; **D**=died (transferred over from Post Mortality Log).

Federal Band number: Record here any federal metal bands birds arrived with; federal bands given to shorebirds in lieu of temporary plastic bands; and federal bands given upon release. WPU will report recoveries and OWCN newly placed bands.

Morphometrics and Age/Sex: If time allows, during processing on dead birds record the unflattened wing, tarsus, bill depth(s), nares to tip, exposed culmen, age, and sex, as appropriate for the species. Proper training is required; refer to the complete protocols for the Wildlife Processing Unit for a thorough description of how to collect each data type.

Morgue Box #: Box # in which the carcasses is placed. If bags are used record those numbers also. Live and dead are given different series (alpha vs. numeric); Special Status and unidentified birds placed in unique boxes. Live are transferred over from Post Mortality Log.

<u>Notes:</u> Any extra observations, e.g., breeding condition; conspicuous cause of death if not related to oil; contamination by other petroleum products (e.g. wrapped in plastic) or other carcasses; and **detection of toe or wing clipping** on dead birds.

OWCN / Wildlife Processing Unit – Photographic Log **For use only when instant camera is unavailable

Station:			Location/Spill N	ame:			
Intake #	Species	Band #	Date	Time	Photographer	Camera/Roll	Frame #
		-	-				

Last modified November 2002 PRBO

Page ____ of ____

Page0f	Log of Post Arrival Mortalities (Received through Live Station) for the Oiled Wildlife Care Network	Comments and Morphometrics (wing, tar, exp cul; and bill depth, nares to tip as appropriate)										
	the Oiled Wild	Morpho- metrics Taken (wing, tar										
	e Station) for	Morgue ^N Box # ¹ F										
	through Live	Date of Death										
Facility_	ies (Received	Arrival Date										
	rival Mortalit	Species										
	Log of Post Arı	Band #										
Name		Intake #										Last updated 15 October 2004
Incident Name		Initials										Last update

Last updated 15 October 2004

Wildlife Response Plan June 2011

Avian Species Codes and Status - For OWCN/Wildlife Processing Unit

Bird species, species status, 4-letter codes, suggested federal band sizes, likelihood of each to be processed at wildlife processing centers, and the type of morgue box in which the corpse should be stored. Species of federal or state special status (endangered, threatened, special concern) are to be placed in morgue boxes designated for special status carcasses. All other identified carcasses are to be placed in morgue boxes with no designation. Unidentified fragments or carcasses are to be placed in morgue boxes designated for unidentified carcasses. This table is not exhaustive and is generalized for all of coastal California. You may encounter species not occurring here (e.g., landbirds); see the Bird Banding Lab website for appropriate federal band size and code (http://www.pwrc.usgs.gov/BBL/manual/bandsize.htm). Birds are listed in alphabetical order.

Species	Code	Band	Likelihood	Morgue Box
Albatross, Black-footed	BFAL	7B	Rare	No Status
Albatross, Laysan	LAAL	7B	Rare	No Status
Albatross, Short-tailed ***	STAL	8	Extremely Rare	Special Status
Alcid, Unidentified	ALCI	n/a	n/a	Unidentified
Auklet, Cassin's	CAAU	3B-3A	Common	No Status
Auklet, Parakeet	PAAU	4	Rare	No Status
Auklet, Rhinoceros *	RHAU	6-5	Common	Special Status
Avocet, American	AMAV	4-4A°	Extremely Rare	No Status
Blackbird, Red-winged	RWBL	2	Rare	No Status
Blackbird, Tricolored *	TRBL	2	Rare	Special Status
Brant *	BRAN	7A	Uncommon	Special Status
Bufflehead	BUFF	5	Rare	No Status
Canvasback	CANV	7A	Rare	No Status
Coot, American	AMCO	6-5	Rare	No Status
Cormorant, Brandt's	BRAC	8	Common	No Status
Cormorant, Double-crested	DCCO	8-7B	Uncommon	No Status
Cormorant, Pelagic	PECO	7A-7B	Common	No Status
Cormorant, Unidentified	CORM	n/a	n/a	Unidentified
Curlew, Long-billed	LBCU	5-6	Rare	No Status
Dowitcher, Long-billed	LBDO	2	Rare	No Status
Dowitcher, Short-billed	SBDO	2	Rare	No Status
Dowitcher, Unidentified	DOWI	n/a	n/a	Unidentified
Duck, Harlequin *	HARD	5	Rare	Special Status
Duck, Ring-necked	RNDU	6	Rare	No Status
Duck, Ruddy	RUDU	6-7A	Uncommon	No Status
Duck, Unidentified	DUCK	n/a	n/a	Unidentified
Dunlin	DUNL	1B-1A	Rare	No Status
Egret, Great	GREG	7A-7B	Extremely Rare	No Status
Egret, Snowy	SNEG	6	Extremely Rare	No Status
Fulmar, Northern	NOFU	6	Common	No Status
Gadwall	GADW	6	Rare	No Status
Godwit, Marbled	MAGO	4	Rare	No Status
Goldeneye, Barrow's *	BAGO	7A	Extremely Rare	Special Status
Goldeneye,Common	COGO	6	Rare	No Status
Goldeneye, Unidentified	GOLD	n/a	n/a	Unidentified
Goose, Canada	CAGO	8	Rare	No Status
Goose, Greater White-fronted	GWFG	7B-8	Extremely Rare	No Status
Grebe, Clark's	CLGR	7A-B	Rare	No Status
Grebe, Eared	EAGR	5	Common	No Status
Grebe, Horned	HOGR	6-5	Common	No Status
Grebe, Pied-billed	PBGR	5-6	Rare	No Status
Grebe, Red-necked	RNGR	7A	Rare	No Status
Grebe, Western	WEGR	7A-B	Very Common	No Status
Grebe, Western/Clark's	WCGR	7A-B	n/a	Unidentified
Grebe, Eared/Horned	EHGR	5-6	n/a	Unidentified
Grebe, Unidentified	GREB	n/a	n/a	Unidentified
Guillemot, Pigeon	PIGU	4A	Common	No Status
Gull, Bonaparte's	BOGU	3-3B	Uncommon	No Status

Gull, California	CAGU	5	Common	No Status
Gull, Glaucous	GLGU	7A	Rare	No Status
Gull, Glaucous-winged	GWGU	7A	Common	No Status
Gull, Heerman's	HEEG	4A	Common	No Status
Gull, Herring	HERG	6	Common	No Status
Gull, Mew	MEGU	4A	Common	No Status
Gull, Ring-billed	RBGU	4A	Common	No Status
Gull, Sabine's	SAGU	3	Uncommon	No Status
Gull, Thayer's	THGU	6	Common	No Status
Gull, Western	WEGU	6	Very Common	No Status
Gull, Western x Glaucous-winged	HYGU	6-7A	Common	No Status
Gull, Unidentified	GULL	n/a	n/a	Unidentified
Heron, Black-crowned Night	BCNH	7A	Rare	No Status
Heron, Great Blue	GBHE	7B	Extremely Rare	No Status
Heron/Egret, Unidentified	HERO	n/a	n/a	Unidentified
Jaeger, Long-tailed	LTJA	4A-4	Rare	No Status
Jaeger, Parasitic	PAJA	4A	Rare	No Status
Jaeger, Pomarine	POJA	5	Rare	No Status
Killdeer	KILL	2	Uncommon	No Status
Kingfisher, Belted	BEKI	3B-3A	Uncommon	No Status
Kittiwake, Black-legged	BLKI	4A	Common	No Status
Loon, Arctic	ARLO	7B	Uncommon	No Status
Loon, Common *	COLO	8	Common	Special Status
Loon, Pacific	PALO	7B	Common	No Status
Loon, Red-throated	RTLO	7B	Common	No Status
Loon, Yellow-billed	YBLO	9	Extremely Rare	No Status
Loon, Unidentified	LOON	n/a	n/a	Unidentified
Mallard	MALL	7A	Rare	No Status
Merganser, Common	COME	7A	Rare	No Status
Merganser, Hooded	HOME	5-6	Rare	No Status
Merganser, Red-breasted	RBME	6-5	Rare	No Status
Murre, Common	COMU	6M	Very common	No Status
Murrelet, Ancient	ANMU	3B-3	Rare	No Status
Murrelet, Craveri's	CRMU	2	Rare	No Status
Murrelet, Marbled ***	MAMU	3B-3	Rare	Special Status
Murrelet, Xantus' *	XAMU	2	Rare	Special Status
Oystercatcher, Black	BLOY	5	Rare	No Status
Peep, Unidentified "Peep" shorebird	PEEP		Itale	Unidentified
Pelican, American White *	AWPE	9-9C °	Rare	Special Status
Pelican, Brown ***	BRPE	8-9	Common	Special Status
Petrel, Mottled	MOPE	3	Extremely Rare	No Status
Phalarope, Red	REPH			
Phalarope, Red-necked	RNPH	1A 1B	Common	No Status No Status
			Common	
Phalarope, Wilson's	NOPI	1A-2	Uncommon	No Status
Pintail, Northern Plover, Black-bellied		6 2P	Rare Rare	No Status No Status
-	BBPL	3B		
Plover, Semipalmated	SEPL	1A-1B	Rare	No Status
Plover, Snowy **	SNPL	1B,1P	Rare	Special Status
Plover, Unidentified	PLOV	n/a	n/a Dama	Unidentified
Puffin, Horned	HOPU	5	Rare	No Status
Puffin, Tufted *	TUPU	6-5	Rare	Special Status
Rail, Black **	BLRA	5	Extremely Rare	Special Status
Rail, Clapper ***	CLRA	5	Extremely Rare	Special Status
Rail, Virginia	VIRA	2-3°	Extremely Rare	No Status
Redhead *	REDH	6	Extremely Rare	Special Status
Sanderling	SAND	1A	Rare	No Status
Sandpiper, Least	LESA	1-1B	Rare	No Status
Sandpiper, Pectoral	PESA	1A	Extremely Rare	No Status
Sandpiper, Spotted	SPSA	1B-1A	Rare	No Status
Sandpiper, Western	WESA	1B	Rare	No Status

Scaup, Greater	GRSC	6-5	Rare	No Status
Scaup, Lesser	LESC	6-5	Rare	No Status
Scaup, Unidentified	SCAU	n/a	n/a	Unidentified
Scoter, Black	BLSC	7A	Rare	No Status
Scoter, Surf	SUSC	7A	Common	No Status
Scoter, White-winged	WWSC	7A	Common	No Status
Scoter, Unidentified	SCOT	n/a	n/a	Unidentified
Shearwater, Black-vented	BVSH	4	Rare	No Status
Shearwater, Buller's	BULS	4	Uncommon	No Status
Shearwater, Flesh-footed	FFSH	4	Uncommon	No Status
Shearwater, Pink-footed	PFSH	4	Common	No Status
Shearwater, Short-tailed	SHOS	4	Common	No Status
Shearwater, Sooty	SOSH	4-5	Common	No Status
Shearwater, Unidentified	SHOR	n/a	n/a	Unidentified
Shoveler, Northern	NSHO	5-6	Rare	No Status
Skimmer, Black *	BLSK	4	Rare	Special Status
Snipe, Common	COSN	3	Rare	No Status
Sora	SORA	2°	Extremely Rare	No Status
Stilt, Black-necked	BNST	3A-4 °	Rare	No Status
Storm-Petrel, Ashy *	ASSP	1B	Rare	Special Status
Storm-Petrel, Black *	BLSP	1A	Rare	Special Status
Storm-Petrel, Fork-tailed *	FTSP	1B	Rare	Special Status
Storm-Petrel, Leach's	LHSP	1B	Rare	No Status
Storm-Petrel, Unidentified	SPSP	n/a	n/a	Unidentified
Surfbird	SURF	2	Rare	No Status
Tattler,Wandering	WATA	3-2	Rare	No Status
Teal, American Green-winged	AGWT	4-4A	Rare	No Status
Teal, Blue-winged	BWTE	5-4A	Rare	No Status
Teal, Cinnamon	CITE	5-4A	Rare	No Status
Tern, Arctic	ARTE	2-1A	Rare	No Status
Tern, Black *	BLTE	2-1A	Extremely Rare	Special Status
Tern, Caspian	CATE	5-4A	Rare	No Status
Tern, Common	COTE	2	Rare	No Status
Tern, Elegant *	ELTE	3	Rare	Special Status
Tern, Forster's	FOTE	3	Rare	No Status
	LETE	1A-1B	Rare	Special Status
Tern, Least *** Tern, Royal *		4A		-
Tern, Unidentified	ROYT	n/a	Rare	Special Status Unidentified
Turnstone, Black	TERN	1/a 2	n/a Rare	No Status
Turnstone, Black	BLTU	2-3		
Turnstone, Ruddy Turnstone, Unidentified	RUTU		Rare	No Status Unidentified
	TURN	n/a 8V	n/a	
Vulture, Turkey Whimbrol	TUVU		Extremely Rare	No Status
Whimbrel	WHIM	4	Rare	No Status
Wigeon, American	AMWI	6	Rare	No Status
Willet Vellewlees Creater	WILL	4	Rare	No Status
Yellowlegs, Greater	GRYE	3-3B 2	Rare Extremely Rare	No Status
Yellowlegs, Lesser Yellowlegs, Unidentified	LEYE YELL	2 n/a		No Status Unidentified
Tenowiegs, Ondentified	TELL		n/a	

*Indicates a California Species of Special Concern **Indicates a species of federal or state threatened status

***Indicates a species of federal or state endangered status ^o Band above the tarsometatarsal joint only.

Last modified 13 October 2004

Marine Mammal & Sea Turtle Species Codes and Status

Marine Mammal and sea turtle species (by common name), species status, and suggested name abbreviation are present Although no official four letter species codes exist for marine mammals and turtles, the convention used for birds was appl The first two letters of the first and last common name were used as the code. This table is not exhaustive, so it is possibl to encounter species not listed. This table has been generalized for all of coastal California.

Common Name	Code Abbr.	Common Name	Code Abbr.
Baleen Whales		Seals & Sea Lions	
Whale, Blue ***	BLWH	Fur Seal, Guadalupe **	GFSE
Whale, Fin ***	FIWH	Fur Seal, Northern	NFSE
Whale, Gray	GRWH	Sea Lion, California	CASL
Whale, Humpback ***	HUWH	Sea Lion, Steller **	STSL
Whale, Minke	MIWH	Otariid, Unidentified	OTAR
Whale, Sei ***	SEWH	Seal, Harbor	HASE
Whale, Baleen - Unidentified	WHALE	Seal, Northern Elephant	NESE
		Phocid, Unidentified	PHOC
Toothed Whales: Dolphins & Porpoises		Pinniped, Unidentified	PINN
Dolphin, Bottlenose	BODO		
Dolphin, Common	CODO	Otters	
Dolphin, Northern Right Whale	NRWD	Otter, River *	RIOT
Dolphin, Pacific White-sided	PWSD	Otter, Sea **	SEOT
Dolphin, Risso's	RIDO		
Dolphin, Unidentified	DOLP	Sea Turtles	
Porpoise, Dall's	DAPO	Turtle, Eastern Pacific Green ***	GRTU
Porpoise, Harbor	HAPO	Turtle, Hawksbill ***	HATU
Porpoise, Unidentified	PORP	Turtle, Leatherback ***	LETU
Whale, False Killer	FKWH	Turtle, Loggerhead ***	LOTU
Whale, Killer	KIWH	Turtle, Pacific (Olive) Ridley ***	ORTU
Whale, Dwarf Sperm	DSWH		
Whale, Pigmy Sperm	PSWH		
Whale, Sperm ***	SPWH		
Whale, Toothed - Unidentified	ODON		
Beaked Whales			
Beaked Whale, Baird's	BABW		
Beaked Whale, Cuvier's	CUBW		
Beaked Whale, Hubb's	HUBW		
Beaked Whale, Unidentified	BEAK		

* Indicates a California Species of Special Concern

** Indicates a species with a threatened status

*** Indicates a species with endangered status

APPENDIX IIIe

VOLUNTEER FORMS

California Department of Fish and Game volunteer information and forms can be found at:

http://www.dfg.ca.gov/ospr/volunteer.aspx