


Response Strategy Site: Skinner Road (RUS-190)


Site Description and Field Notes								
River Width: 25 meters (82 feet)	Site Location/Segment: RUS-SN-C-010 Site is an off road/levee that runs along the west side of the Russian River behind private property (i.e., wineries).							
Gradient: Medium	The access site may be under water during high flow events. Short stretches of sand/dirt adjacent to the water may limit response activities.							
Site Contact/s:	Vehicular Access: 4WD Pick-Up, ATV							
Sonoma County Fire and Emergency Services	Recreational Use: N/A; Rafters/boaters may come from up/down stream							
Hazardous Materials Unit (707) 565-1152	Boat Launches: Boat would have to come from downstream at the Wohler Bridge Fishing Access boat launch							
	ESI Shoreline Type: 5 – Mixed sand/gravel beach and gently sloping banks; 9B – Vegetated low banks							

Site Images



Upstream





Page 2 of 3

Downstream

Entrance

RR = River Right RL = River Left

Photo Date: 06/06/2017

Response Strategy Site: Skinner Road (RUS-190)

Page 3 of 3

Site Objectives: Collection

Implementation: When environmental conditions are favorable, get access to levee road from appropriate entity (e.g., law enforcement, etc.). Deploy boom to collect product along the west side of the river. Boat would have to launch from Wohler Bridge Fishing Access.

Staging Area Location and Capabilities/Amenities/Waste Management: Staging equipment on site may be difficult due to narrow road and soft substrate.

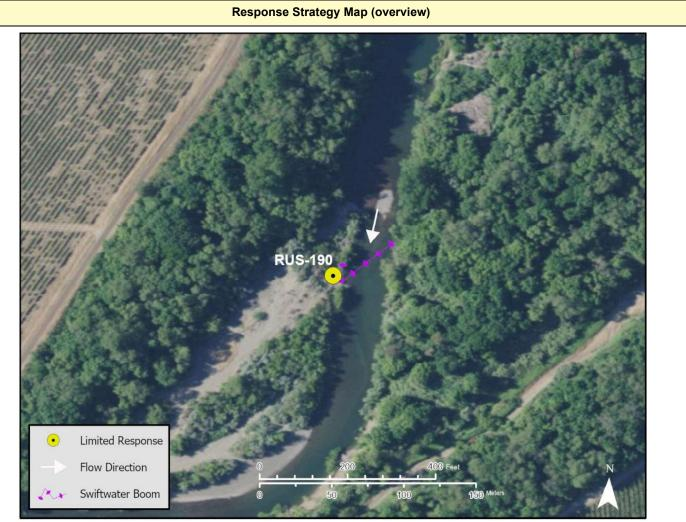


Table of Response Resources						
Туре	Sub-Type	Size	Unit	QTY - Unit	Special Equipment or Comments	
Boom	Swiftwater	8	in	200 feet		
Anchors	Danforth	40	lb	2	2 midstream anchors	
Stakes				3	Use to anchor boom on the shoreline	
Personnel				4		