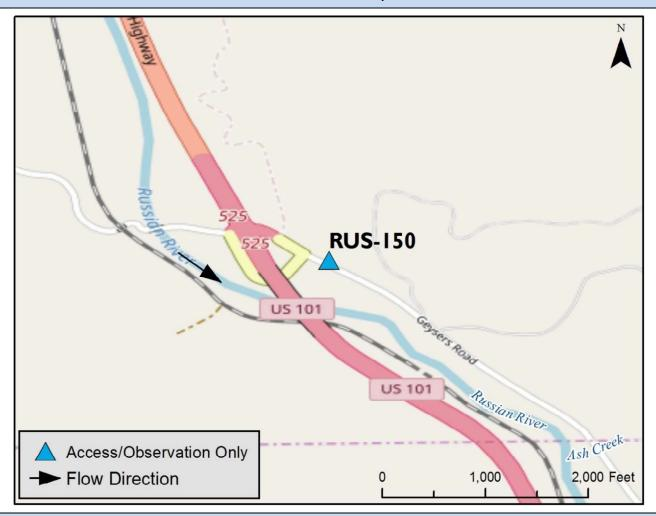
Access/Observation Site: Geysers Road Access (RUS-150)		Page 1 of 2
Latitude: 38.85741 Longitude: -123.03605	Driving Directions	
Highway Post Mile: MEN 0.497  Railroad Milepost: N/A	From Hwy 101 (north of Cloverdale), take exit 525 onto Geysers Rd. Proceed ~0.10mi and park in a pull out along side of the road. There is a dirt trail at this location that leads down to the river.	
Nearest Address: Thomas Guide #: 239/1D Cell Service: Yes		

## **Overview Street Map**



## Hazards, Restrictions and Advice for Responders

- Parking is off the side of a road
- Swift water during winter and spring flows
- Trip and fall hazards, slippery when icy or wet
- Access to shoreline is down a steep narrow path

### **Site Description and Field Notes**


Site Location/Segmentation: RUS-MN-C-030

There is an observation point near the Mendocino/Sonoma County border. Access to the shoreline is down a narrow dirt pathway. The shoreline is made-up of mixed sand/gravel with sloping, vegetated banks. Much of the shoreline is heavily vegetated, making access difficult. Water moves swiftly at most time of the year. River width is 25 meters (82 feet). Private property is just upstream (near southbound 101 onramp) which may offer additional shoreline access.

#### Site Contact/s:


Mendocino County Environmental Health - (707) 234-6625

# Site Images





Upstream



Straight Across

Downstream

RR = River Right RL = River Left

Photo Date: 11/21/2017