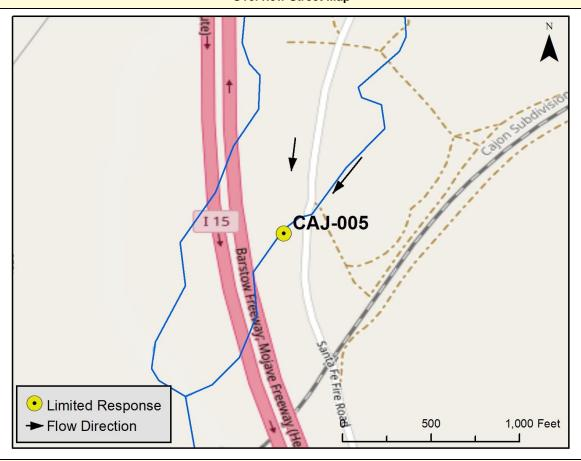
Response Strategy Site: Pipeline North (CAJ-005) Page					
Latitude: 34.322913 Longitude: -117.481145	Driving Directions				
Highway Post Mile: SDB-15-22.1	From North I-15 take the exit to Hwy 138. At the top of the off-ramp continue straight but take the dirt road (Santa Fe Rd.), to the right of the freeway entrance. Continue down dirt road 1 mile.				
Railroad Milepost: BNSF 59 30	From South I-15 take the exit to Hwy 138. Turn left and go over the freeway. Turn left as if going back on the freeway but take the dirt road (Santa Fe Rd.), to the right of the freeway entrance. Continue down dirt road 1 mile.				
Nearest Address and Thomas Guide #: 4654 C-6					
Cell Service: Yes					

Overview Street Map



Hazards, Restrictions and Advice for Responders

- Narrow dirt road
- Steep stream sides
- Strategy/Response will depend on water flow
- Rattlesnakes

Resources-At-Risk (Site and Downstream)

Ecological: Coast Horned Lizard, short-joint beavertail


Economic: N/A

Tribal: Contact the Native American Heritage Commission at (916) 373-3710. **Cultural and Historic:** Contact the Southwest Information Center at (657) 278-5395.

River Width: 10 meters (33 feet) Gradient: Medium Site Contact/s: N/A River Width: 10 meters (33 feet) Access: 4WD Pick-Up Recreational Use: N/A Boat Launches: N/A

Site Images

ESI Shoreline Type: 3B Exposed, eroding banks in unconsolidated sediments







Downstream



Straight Across

RR = River Right RL = River Left

Photo Date: 12/28/2017

Site Objectives: Earthen berm/underflow dam to prevent further movement of oil down gradient and collection of oil.

Implementation: Minimize ingress and egress routes through vegetation to prevent erosion and disturbance of the surrounding ecosystem. Weather and water flows will determine specific site strategies.

Staging Area Location and Capabilities/Amenities/Waste Management: Limited staging on dirt road.

Response Strategy Map (overview)

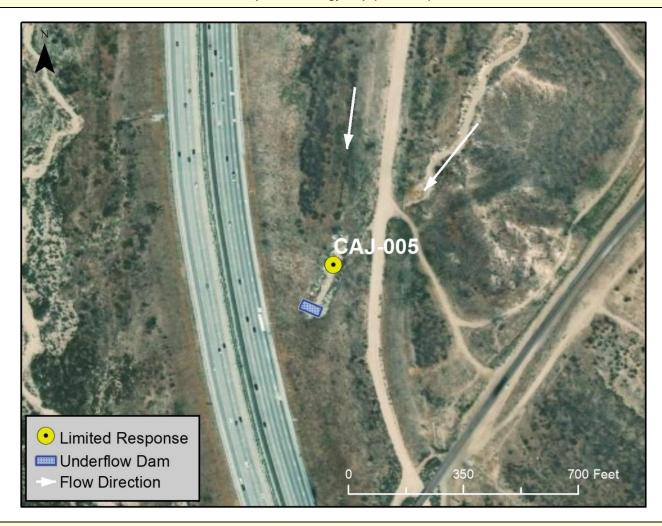


Table	e of I	Resn	onse	Res	ources
I abi	e oi i	762D	unse	K E S	ources

Туре	Sub-Type	Size	Unit	QTY - Unit	Special Equipment or Comments
Backhoe					For earthen berm/underflow dam
Piping					For earthen berm/underflow dam